The European Atlas of the Seas

www.european-atlas-of-the-seas.eu

Bringing the sea to the classrooms in the Black Sea countries – 05/11/2021



Where is coastal erosion taking place? Does it affect us?

What type of litter can be found in the sea? What can we do about it?

Where can I visit an aquarium?


How many tons of fishery products are caught by year in my country?

What is the closest river to where I live? How far is it? How is it linked to the sea?

How do we know what we know about the ocean? What kind of instruments are used to collect information at sea Where are they deployed?







What is the European Atlas of the Seas?

- A digital interactive learning tool
- Stunning marine maps and interactive oceanic information covering a wide range of popular marine topics
- 285 interactive map layers and possibility to create custom maps
- All information and maps are easily accessible: no need to create an account
- Maps are available in the 24 official languages of the European Union
- Maps can be quickly printed, shared and embedded in presentations





What topics are covered in the European Atlas of the Seas?







Sea bottom









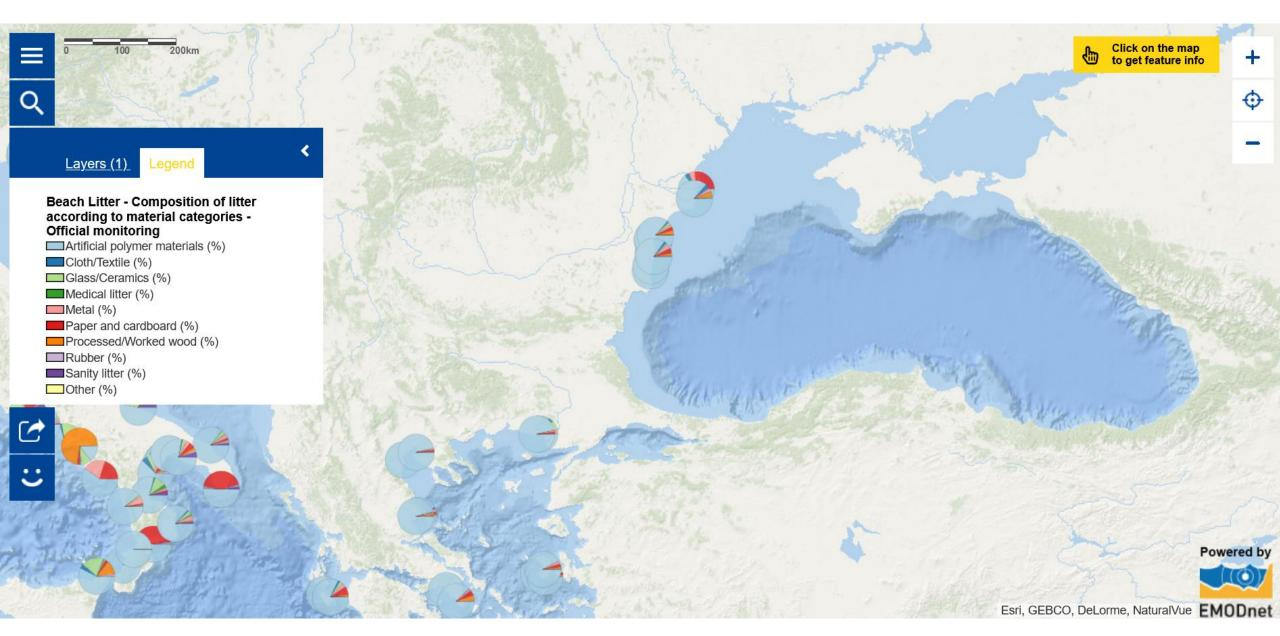




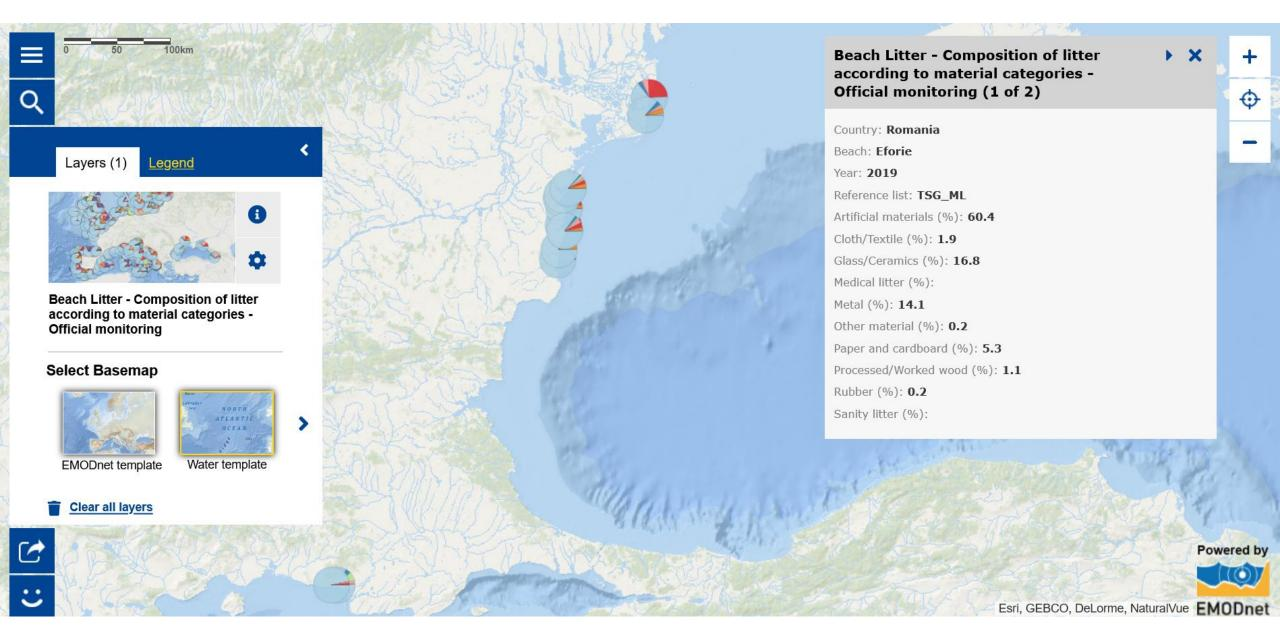




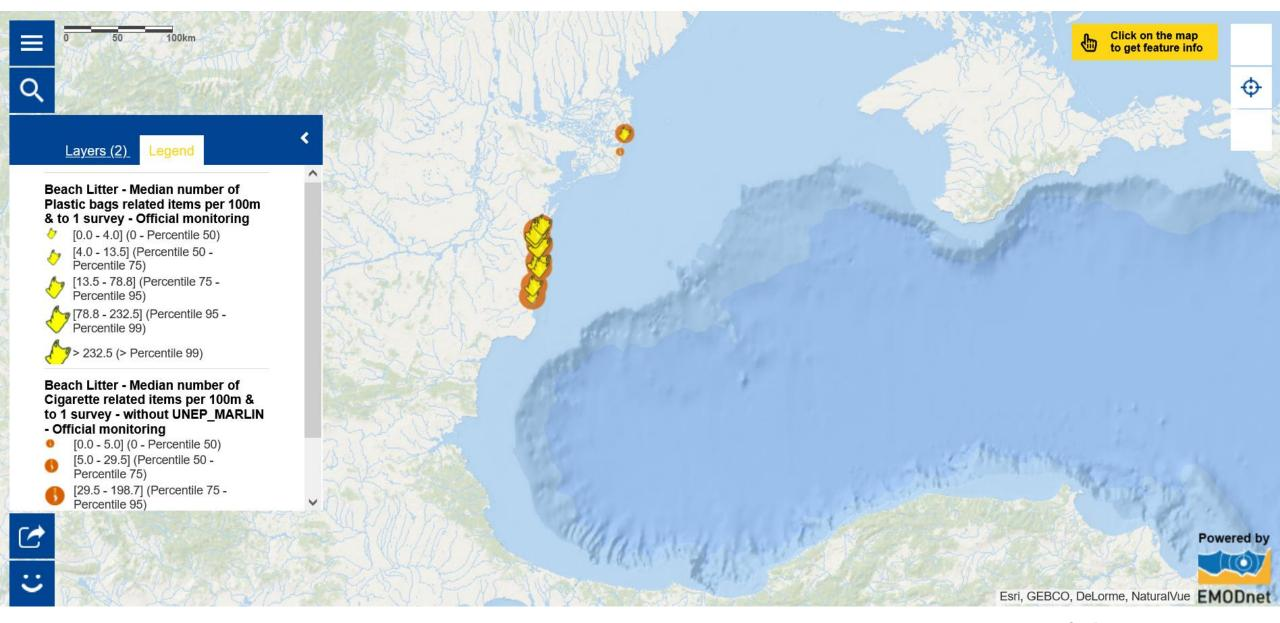




www.european-atlas-of-the-seas.eu



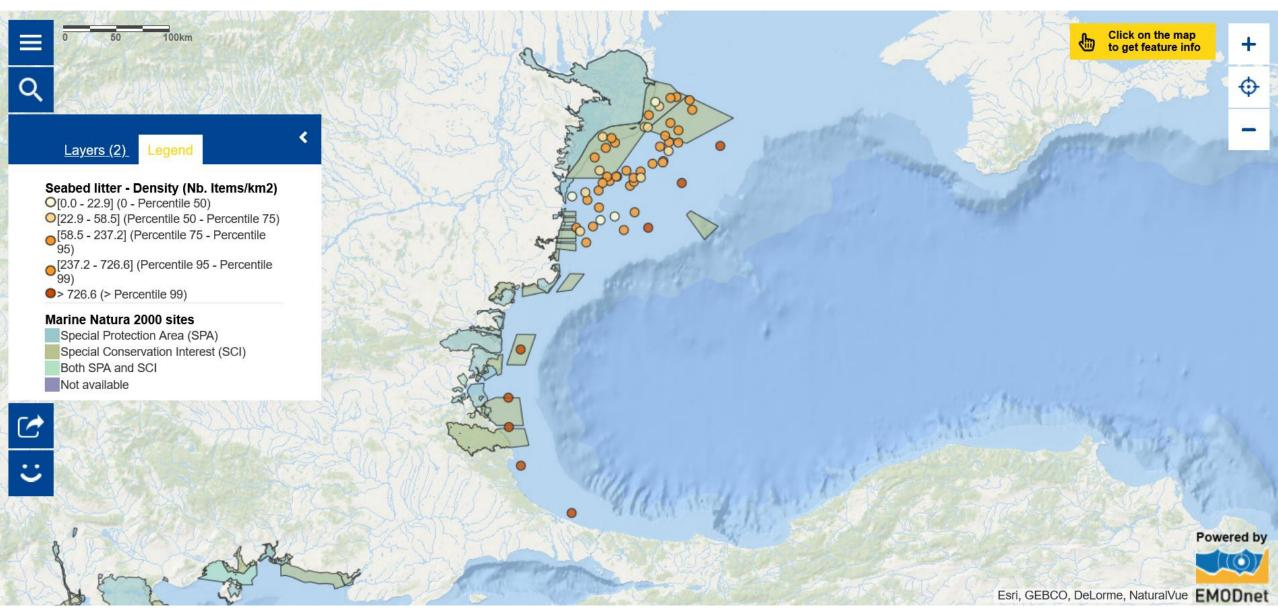
www.european-atlas-of-the-seas.eu



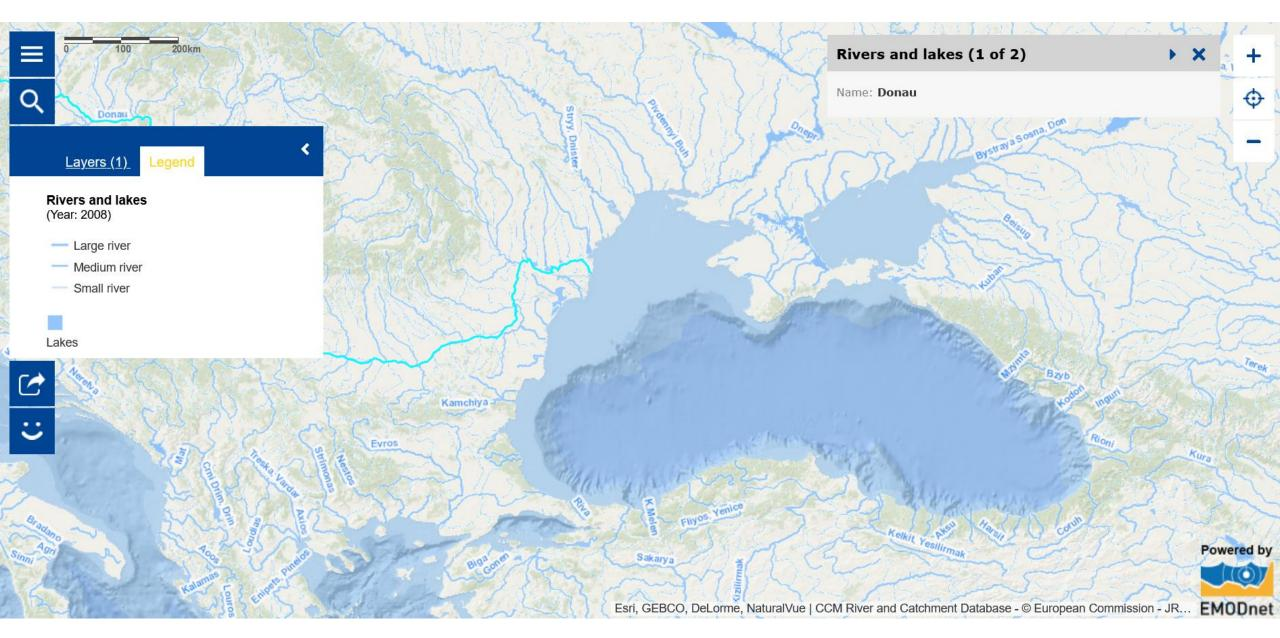
www.european-atlas-of-the-seas.eu



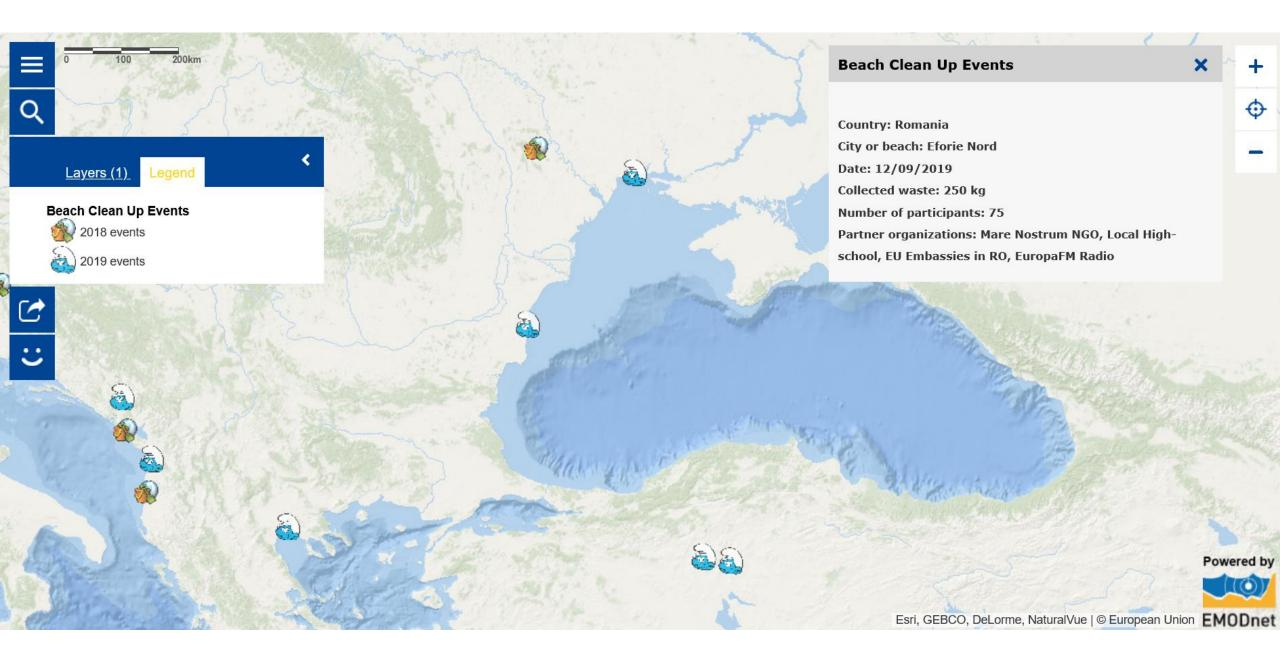
www.european-atlas-of-the-seas.eu



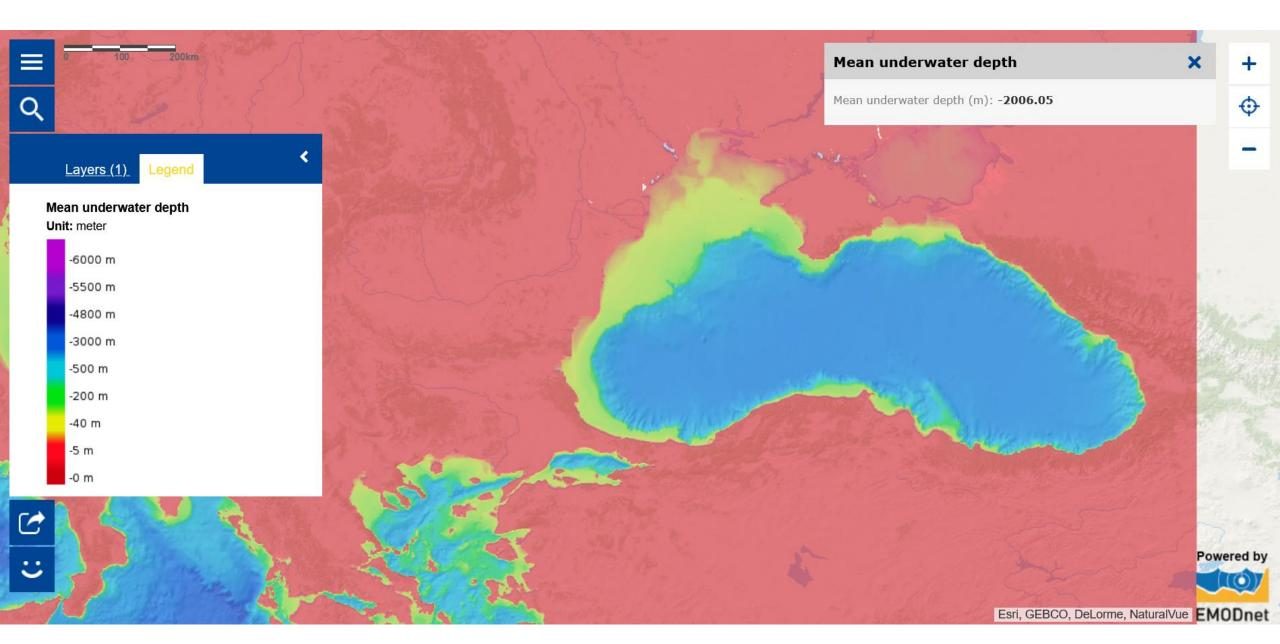
www.european-atlas-of-the-seas.eu



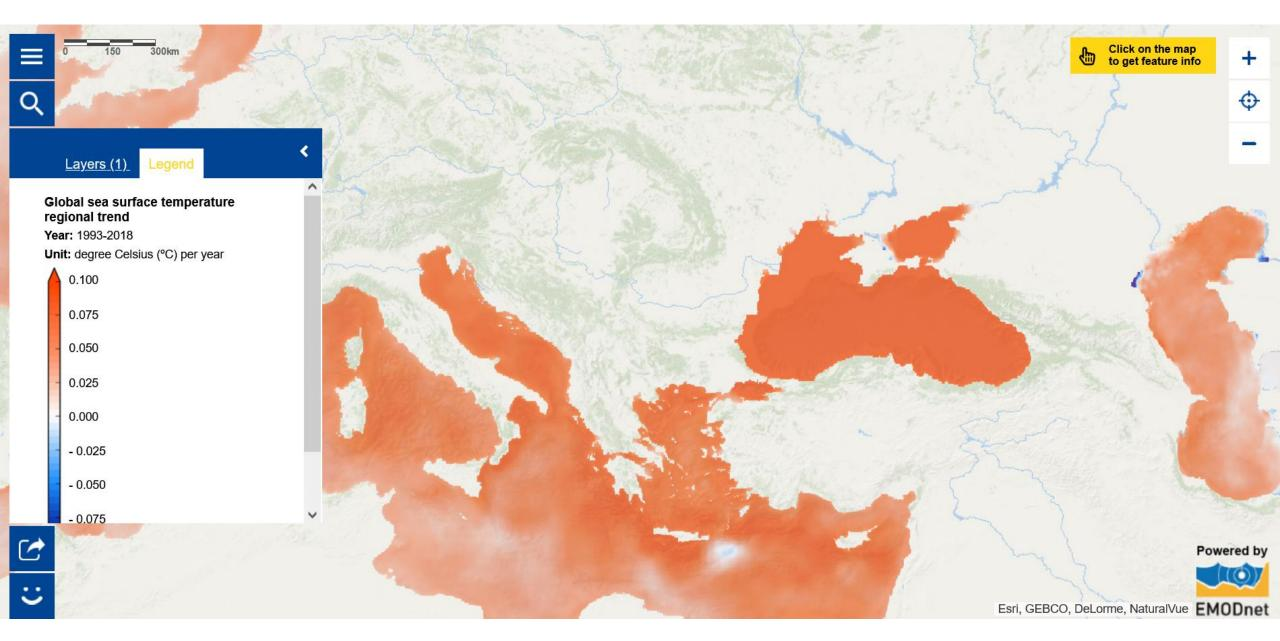
www.european-atlas-of-the-seas.eu



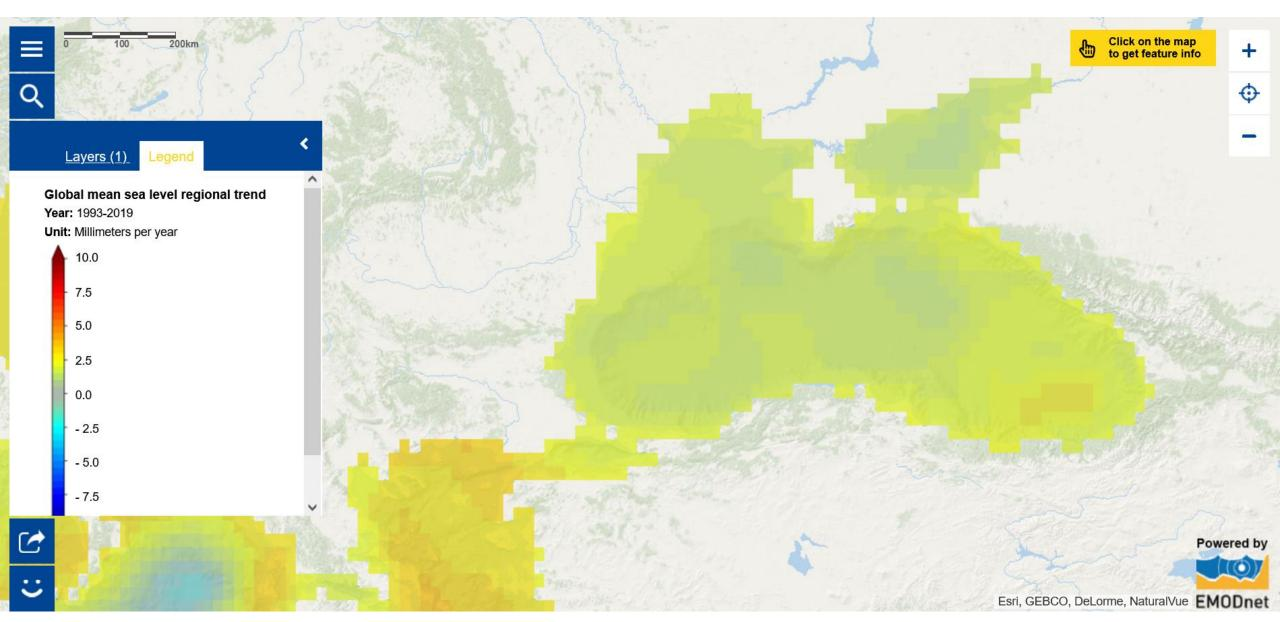
www.european-atlas-of-the-seas.eu



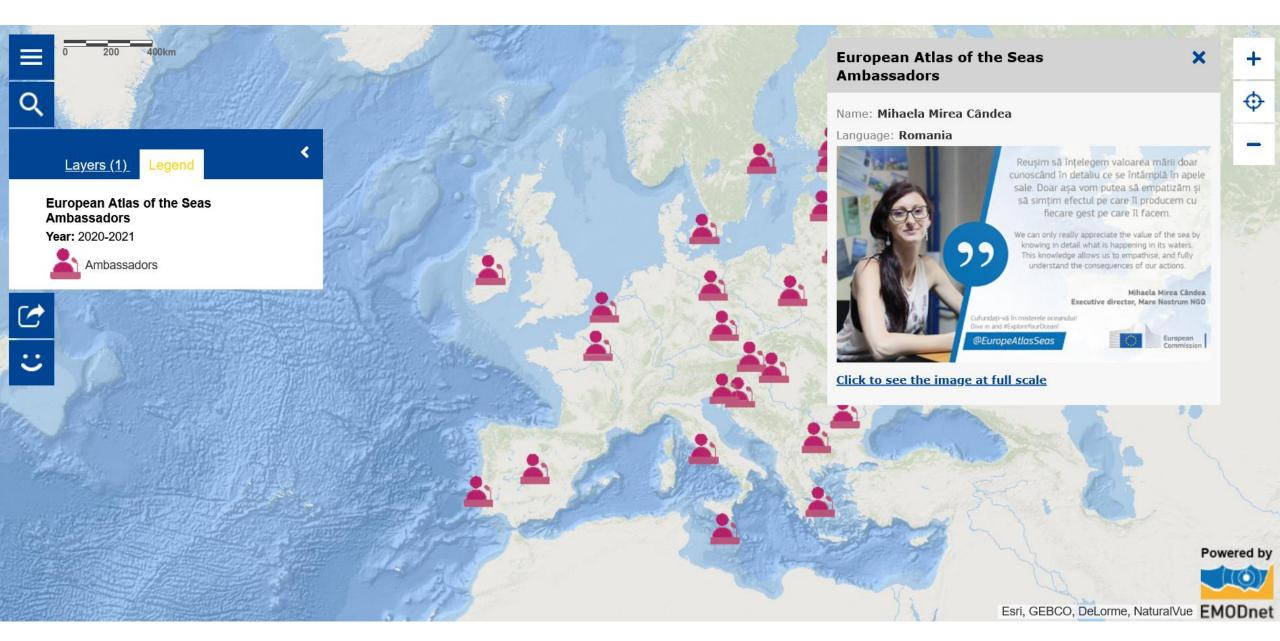
www.european-atlas-of-the-seas.eu



www.european-atlas-of-the-seas.eu

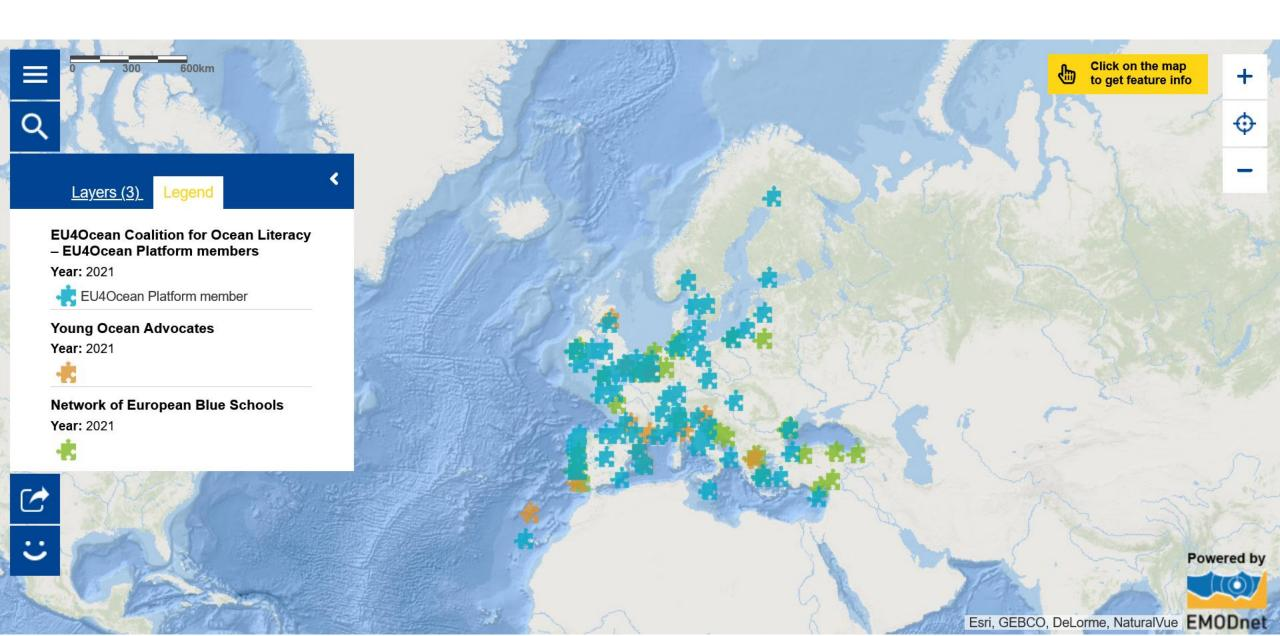


www.european-atlas-of-the-seas.eu

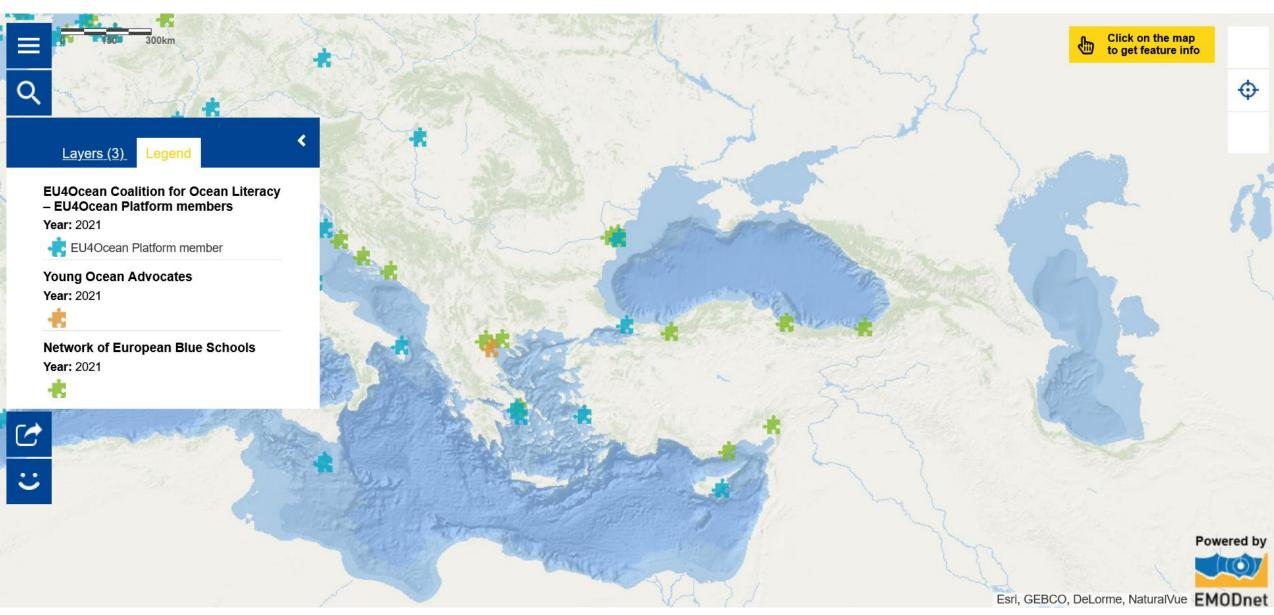


www.european-atlas-of-the-seas.eu

Ocean Literacy – EU4Ocean Coalition – www.eu-oceanliteracy.eu



Ocean Literacy - EU4Ocean Coalition - www.eu-oceanliteracy.eu



Behind the Atlas...

- The European Atlas of the Seas is an initiative of the Directorate General for Maritime Affairs and Fisheries (<u>DG MARE</u>) of the European Commission
- It is managed by the European Marine Observation and Data Network (EMODnet) Secretariat, which is financed by the European Union, since 2017. EMODnet is a network of organisations working together to observe the sea and to make the marine data collected freely available and interoperable.





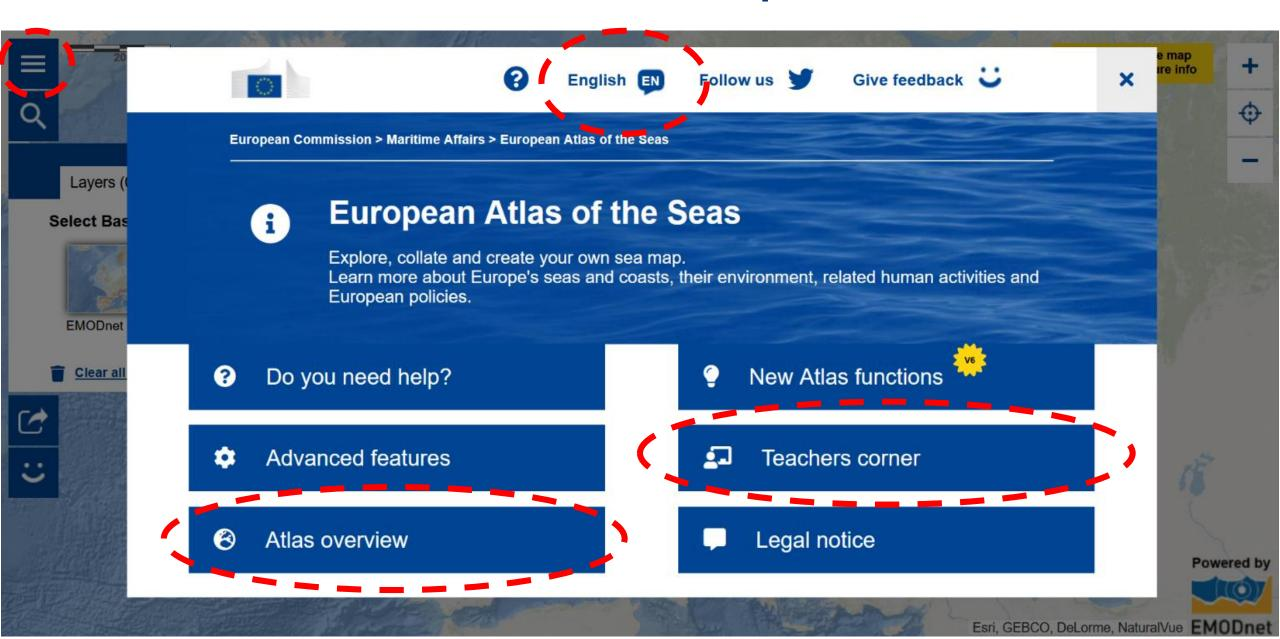
Where does the data come from?

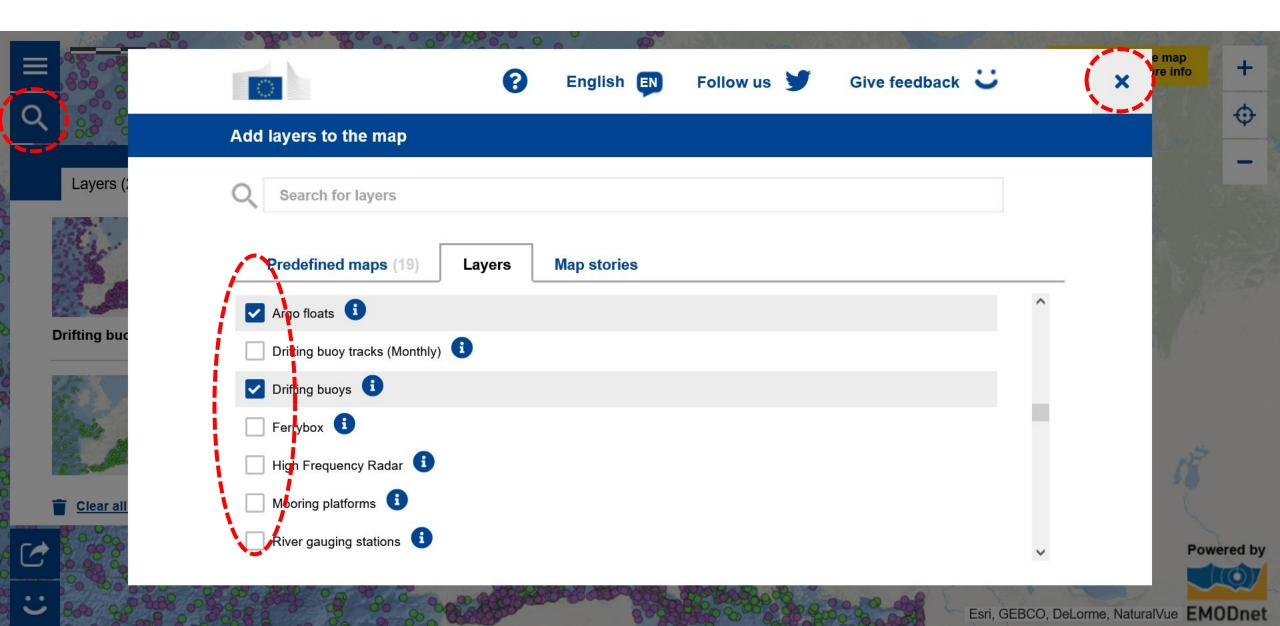
- European Commission, Directorate General for Maritime Affairs and Fisheries (<u>DG MARE</u>)
- Other services of the European Commission
- The European Marine Observation and Data Network (EMODnet)
- The <u>European Environmental Agency</u>
- Eurostat
- Copernicus Marine
- Joint Research Centre
- •

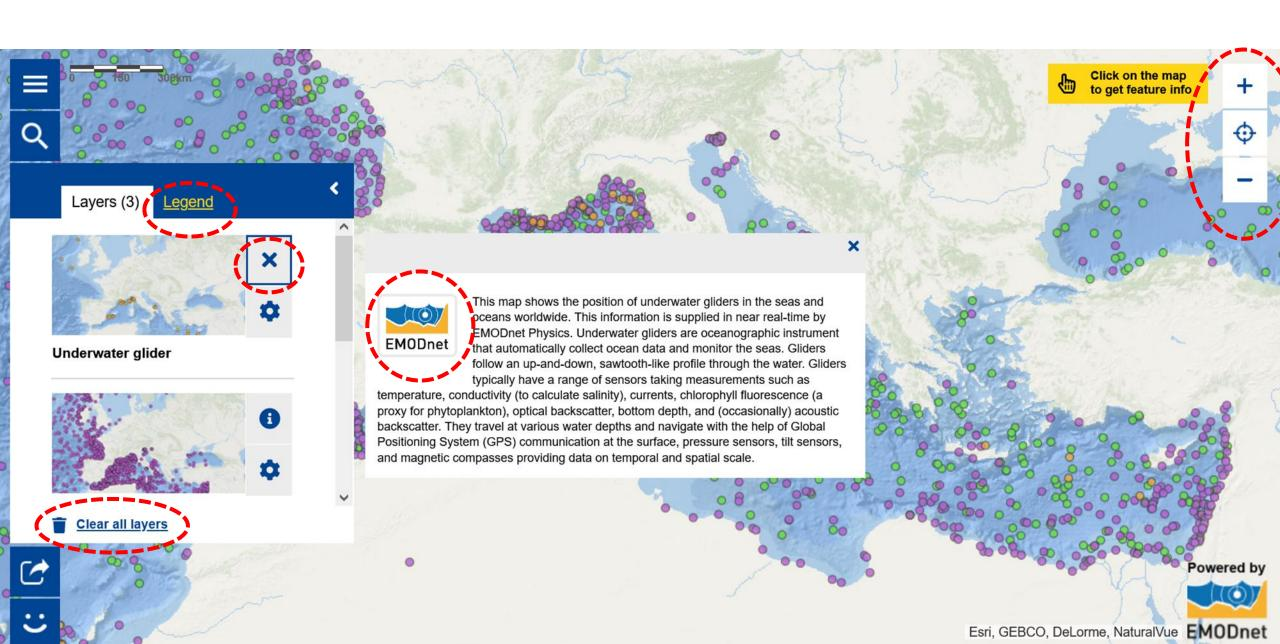


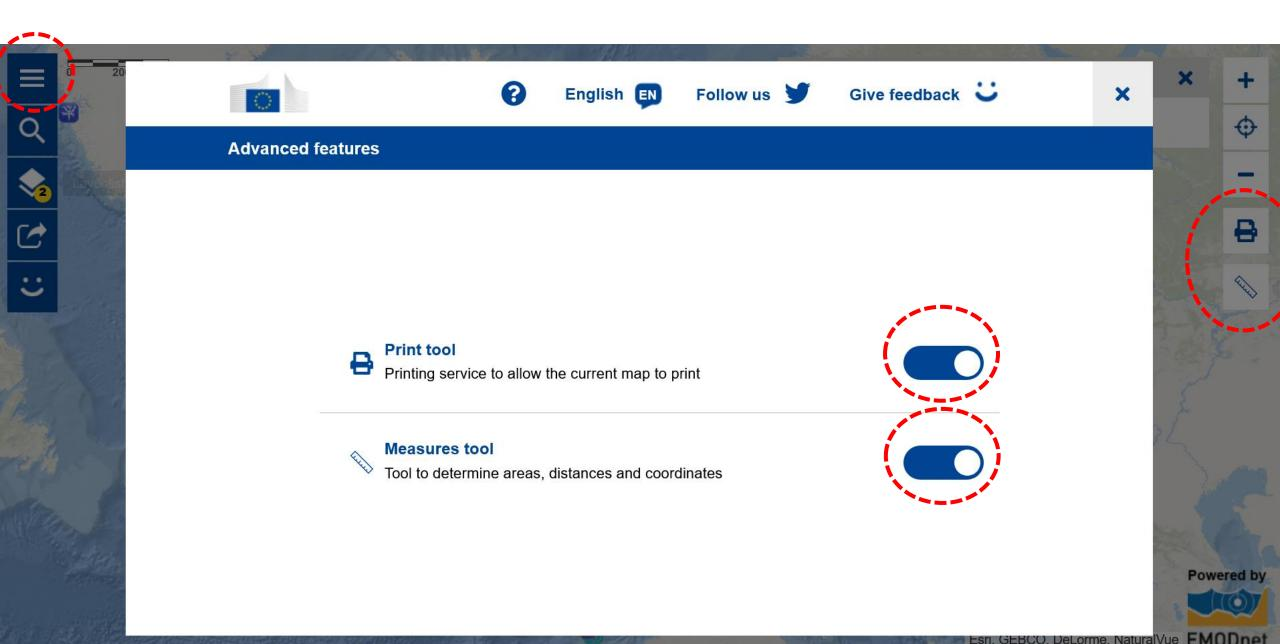


www.european-atlas-of-the-seas.eu

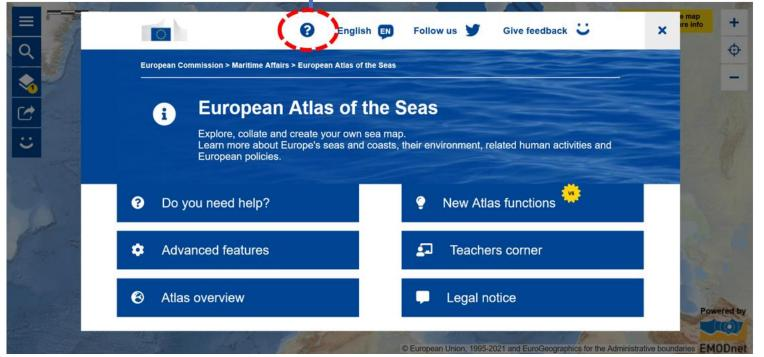






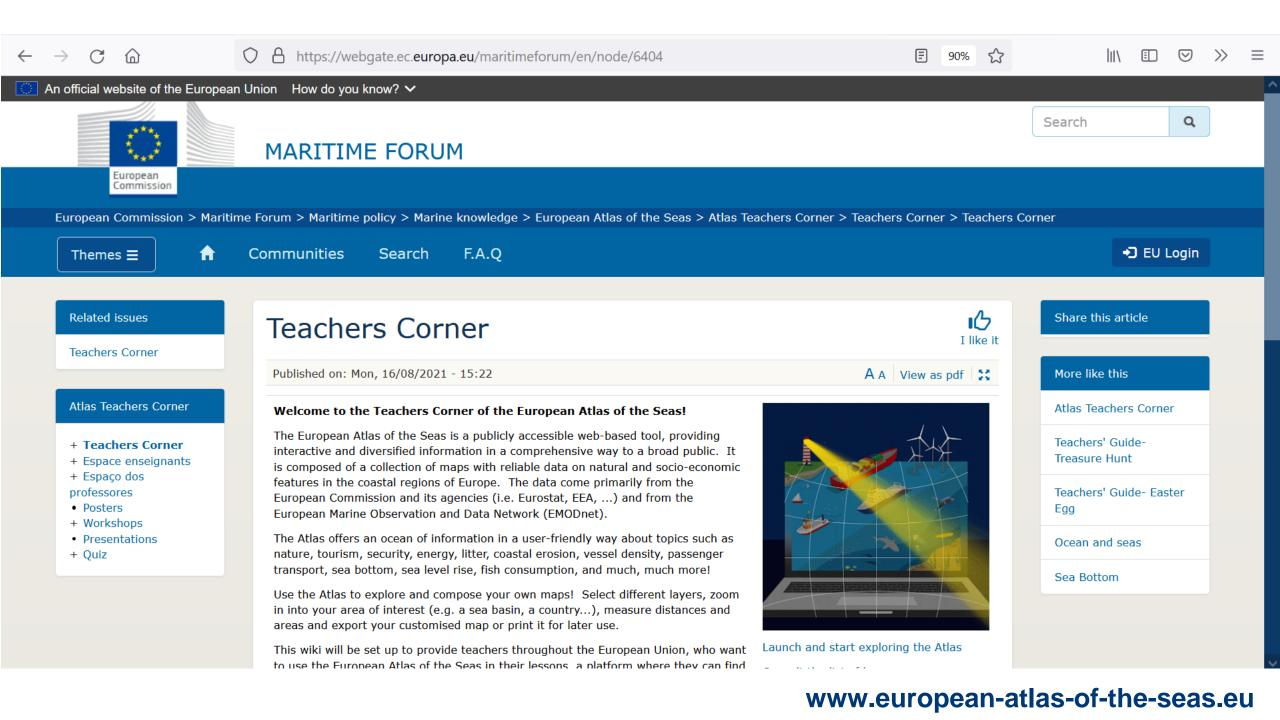


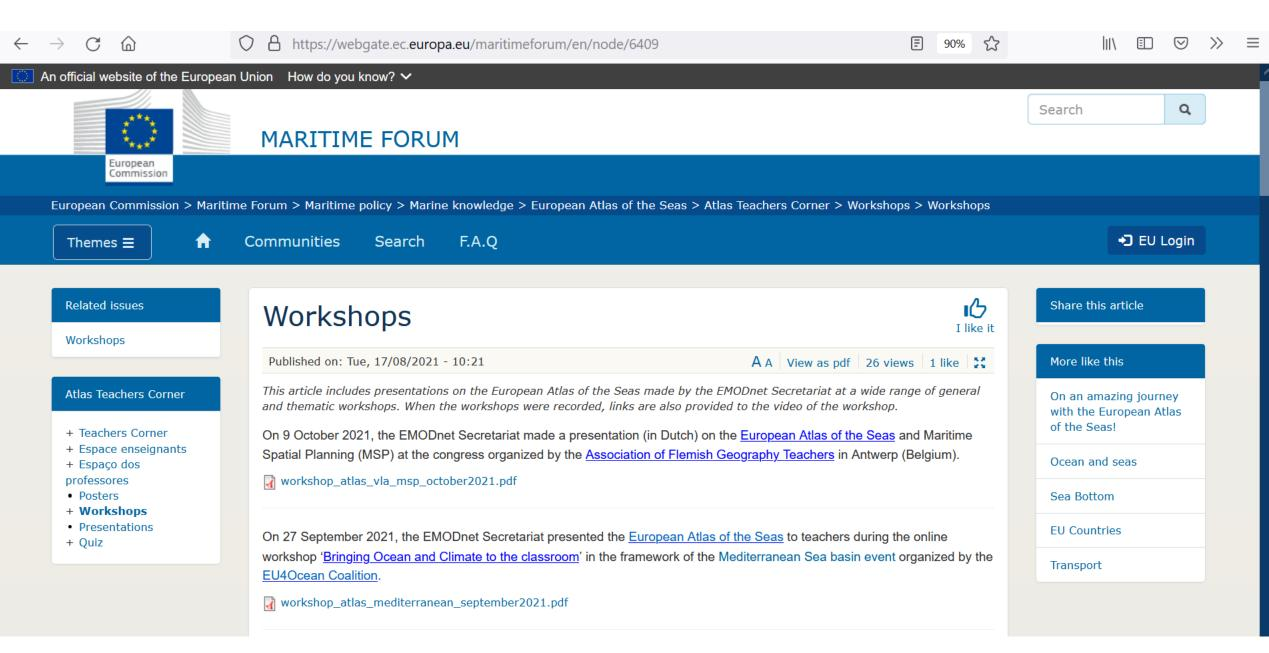


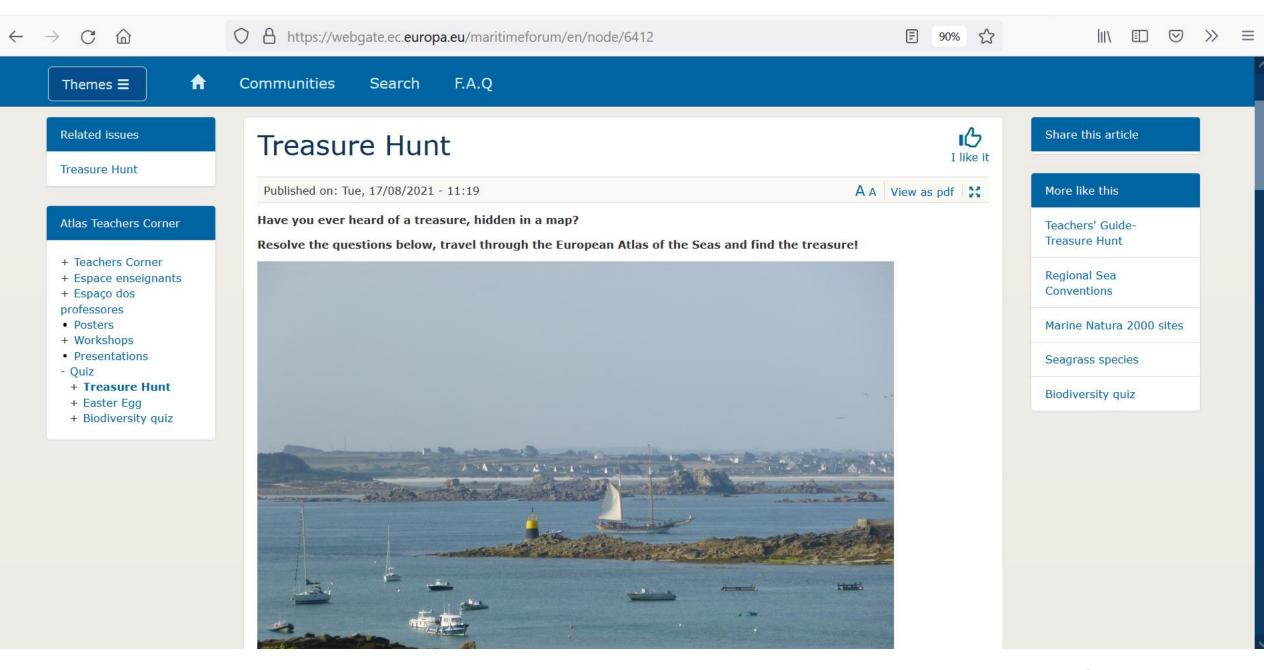












 @EuropeAtlasSeas www.european-atlas-of-the-seas.eu nathalie.van.isacker@emodnet.eu







Credit picture: Mare Nostrum

www.european-atlas-of-the-seas.eu