



8th Regional Technical Workshop 21st October 2014

IMP-MED Project Achievements

Nick Marchesi Team Leader, IMP-MED Project



Summary



- National Level
 - IMP Mainstreaming
 - TA Activities
- Regional Level
 - Regional Events
 - VKC





Main Project Achievements

National Level



National level (IMP-MED Phase 1 and 2)





Policy

General policy/"mainstream" (FROM WORKPLAN)	Project end October 2014	Level of achievement
Policy and development of Action plan / roadmap	Most PC have developed a National IMP Work Plan. Level of detail and comprehensiveness of the Work Plans varies from country to country depending on national capacity and level of priority attributed to IMP	OK!
Long term national vision within Mediterranean dimension	National IMP Work Plan providing a vision of IMP development for the period 2015-2020.	ок!
Support to small ("core") groups of key Ministries / Authorities and wider stakeholders involvement	Different forms of inter-ministerial cooperation in place in each PC (e.g. national workshops). Project has provided tailored support in the context of the TA activities (see below)	Ok!

National level (IMP-MED Phase 2)





Technical Assistance

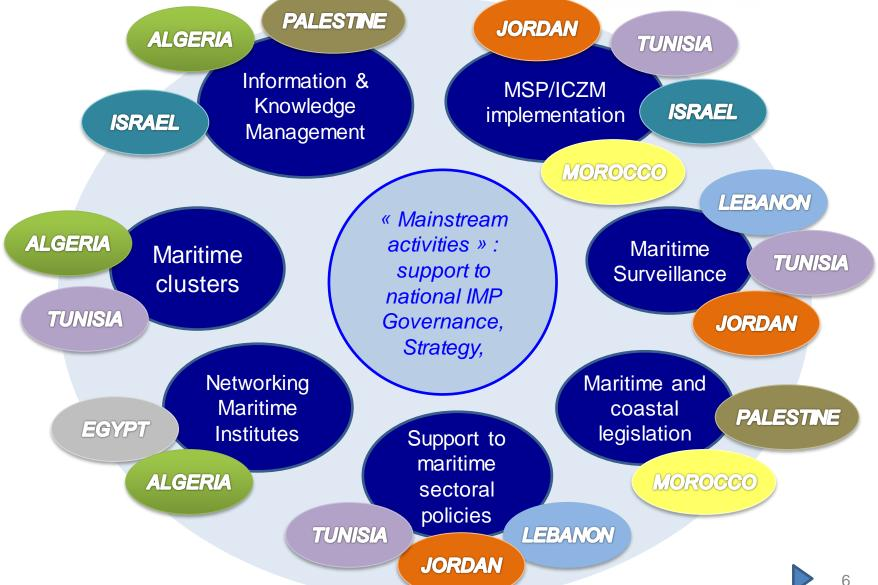
	Technical Assistance priorities (FROM WORKPLAN)	Project End October 2014	Level of achievement
>	IMP Related requirements e.g. Regulatory Framework, MSP, ICZM, fisheries, protection of marine environment	TA actions of each Country identified, selected and implemented. 19 TA activities covering all countries implemented in Phase II.	OK!
	Assistance to get externally funded "focused studies" & Prepare Terms of Reference for pilot studies	At least 50% of TAs provided included the preparation of ToRs for specific studies or pilot projects to be funded by other sources (e.g. twinning, TAIEX) Launched as part of TA programme	OK!
>	Identify and support cross border cooperation	Support to the initiative for the creation of a VTS for the Maghreb region promoted by DG MARE / UfM.	OK!
>	Review and share results	Part of the deliverables have been or will be published on the IMP-MED project website. Website will be kept on-line beyond project life.	OK!

TA ACTIVITIES

Requests Received from PCs







October 2014 Brussels,

TA Activities - Algeria



TA Project	CDD.	Objectives/expected results	Deliverable(s)
Improve coop	eration between and n of knowledge	The national framework managing maritime related information was reviewed and analysed with the purpose of providing recommendations to improve governance and pave the way for the creation of a national VKC.	Report with recommendations
Development maritime clus		Benchmarking and assistance to creation of a national maritime cluster.	Report with recommendations
Strait of Gibraltar Alboran Sea	Medite	GRC Aegean Ionian Myrtoan Sea Sea	TUR Au E SYR
MAR	Algeria	MLT Libyan Sea of Crete Libyan Sea	ISR JOR 30 N
	DZA	LBY	EGY
MRT MII			Son

Algeria & Tunisia Case Study 1: National Maritime Clusters





...







Assistance Technique IMP-MED

Algérie

Projet de Cluster Maritime National

Juillet 2014

ATKINS



TA Activities - Egypt







LBY

Egypt Case Study 3 : Arab Academy











A study of the changing and future skill needs of the maritime and marine sectors

Final Report
July 2014



October 2014 Brussels, 21st

MLI

TA Activities - Israel



TA Project	Objectives/expected results	Deliverable(s)
Development of a nation Maritime Policy	al Review of the bid for the development of national maritime policy.	a -
Indicators for the IMP	Recommendations for the future evaluation of the national IMP and definition of a set of indicators as support to IMP evaluation.	nd Guidelines. Publish if
Support the improvemer national database/knowl centre	<u> </u>	Guidelines. Publish if FP agrees.
Gibralar Alboran Sea	Mediterranean Ionian Myrtoan Sea Sea Sea Sea Sea of Crete	TUR 40 Chician sea SYR CYP LEN IRO
MAR DZA	TUN Libyan Sea S	ea Israel JOR 30 SAU
Tropic of Cancer	LBY	EGY Real Sea

20°E

October 2014 Brussels,

TA Activities - Jordan

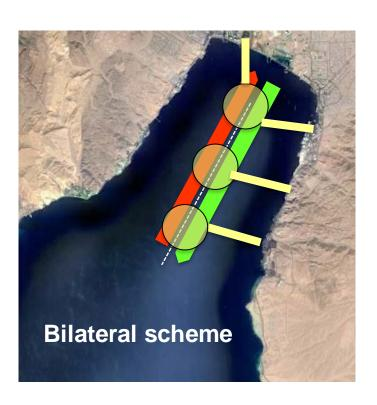


TA Project	Objectives/expected results	Deliverable(s)
TSS off Aqaba coasts	Identification of a series of alternative options for the development of a Traffic Separation Scheme (TSS) in the Gulf of Aqaba and recommendations for implementation.	Report with recommendations
Environment	Preparation of ToRs for the development of an hydrodynamic model for the Gulf of Aqaba with the aim of predict the consequences of point source pollution from individual port facilities in Jordan.	ToRs
Strait of Gibraltar Alboran Sea	Mediterranean Ionian Myrtoan Sea Sea Sea	TUR -40°E SYR
MAR	TUN Sea of Crete Libyan Sea Sea	Jordan JOR 30 N
Tropic of Cancer	LBY	EGY

20°E

Jordan Case Study 2 : TSS







21st October 2014

TA Activities - Lebanon



TAProject	Objectives/expected results	Deliverable(s)
Development of national VTS/VTMIS network	Revisit ToRs and RFP for VTMIS network.	ToRs
Search and Rescue Centre	Preparation of ToRs for the creation of a Search and Rescue Centre	ToRs
Aquaculture	Preparation of ToRs for the definition of a national aquaculture strategy	ToRs
Coastal dynamics	Guidelines for sediment management	Guidelines. Publish if FP agrees
Mapping and charting	Preparation of ToRs and RFP for bathymetric survey of Lebanese waters and coasts.	ToRs
MAR MAR DZA	Ionian Sea	Collicion Sea SYR Lebanon ISR JOR 30 M SAU EGY Regy

October 2014 Brussels,

TA Activities - Morocco



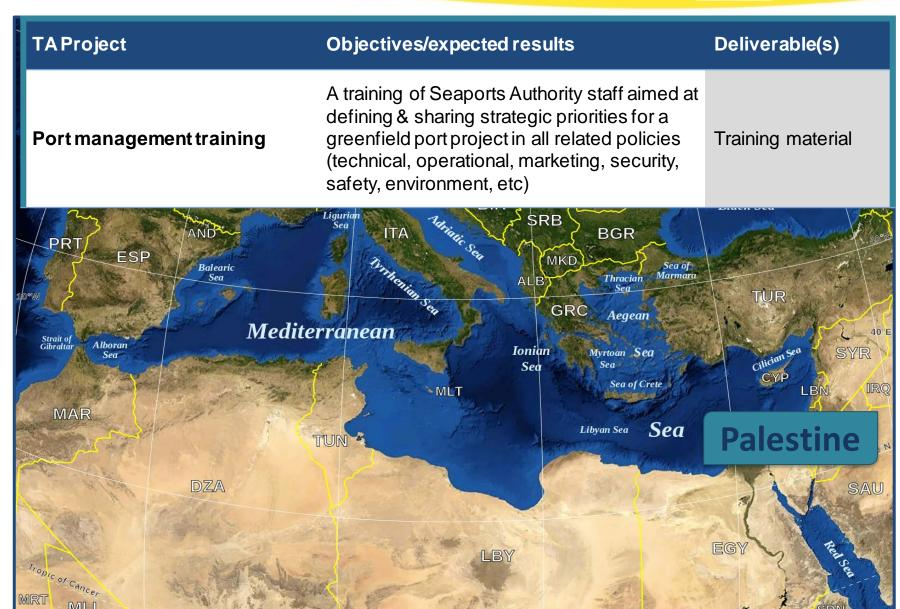
TAProject	Objectives/expected results	Deliverable(s)
Coastal strategy	Analysis of the draft specifications of the coastal strategy tender and recommendations for better integration of maritime issues.	ToRs
Spatial Planning Law and coastal areas Coastal law and ICZM	Analysis of the draft Law on Planning and Coastal bill and recommendations for taking into account governance issues of the sea: national, regional, local.	Report. Publish if FP agrees
Strait of Alboran Sea Morocco DZA	Crranean Ionian Sea Sea Sea Sea of Crete Libyan Sea Sea	CHICAMISEA SYR CYP LBN IRQ ISR JOR 30 N
Tropic of Cancer. MRT DALL	LBY	EGY Real Sea

2014 October Brussels

TA Activities - Palestine







TA Activities - Tunisia





TA Project	Objectives/expected results	Deliverable(s)	
Implementation of MSP/ICZM	Feasibility of a MSP in Djerba	Report with recommendations	
Development of national maritime cluster	Support to creation of a national maritime cluster	Report with recommendations	
Port management	Audit for port reception facilities (MARPOL).	Report with recommendations	
MAR	erranean Ionian Myrtoan Sea	TUR 40 E SYR Cyp LBN IRQ ISR JOR 30 N	
DZA Tropic of Cancer MRT MILI	LBY	EGY Ransen	





Main Project Achievements

Regional Level

Regional level





Work Pla	an Phase	e 2
----------	----------	-----

Ongoing Actions (Phase 1 + 2) (FROM WORKPLAN)	Project End October 2014	Level of achievement
Preparation of draft regional Action Plan / Roadmap	 Limited progress except for exchanges during the regional events Some interest in a common approach in particular areas 	Not Mature
Assistance to EC - annual Working Group Meetings - other regional events	- Support the the organisation and participation of Partner Countries in different regional meetings (see list later)	ок!
Regional Meetings and Technical Workshops - on IMP concepts and application - Networking between participants	 4 Regional Workshops and 8 Technical Workshops More than 15 specific technical issues addressed Strong networking 	ОК !
- Coordination with other projects	Coordination with Cluster Project, CBC-MED etc.	ОК !

Regional level Work Plan Phase 2





New actions (Phase 2)	Project End October 2014	Level of achievement
IMP Virtual Knowledge Centre - design architecture - launch VKC	 Feasibility study completed VKC launched and recommendations for further development provided Future hosting options explored 	OK!
Communication targeting stakeholders' understanding and extended to private sector	Only in the context of the National Clusters studies	
Training course (if needed)	No project resources	N/A
Support and technical contribution to EC cooperation initiatives	Contribution to EC cooperation initiatives (FEMIP, EMD)	OK!
Identification of North / South cooperation on specific related interventions	Possibly, to be assessed based on future conclusion of specific TA activities	Not mature







The one-stop digi-gate for Marine and Maritime Knowledge in the Mediterranean www.imp-med.eu/vkc

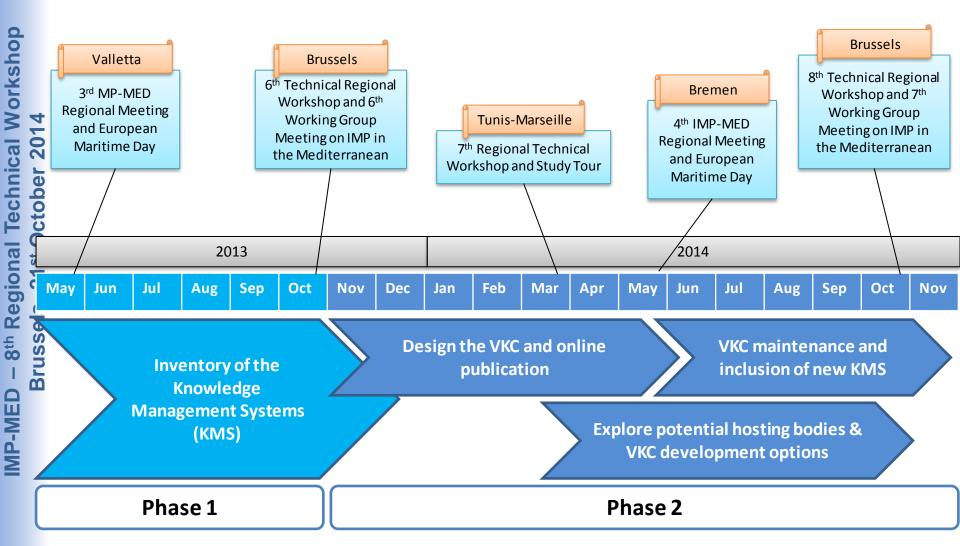




Phase 2: Overview







Phase 2: VKC establishment





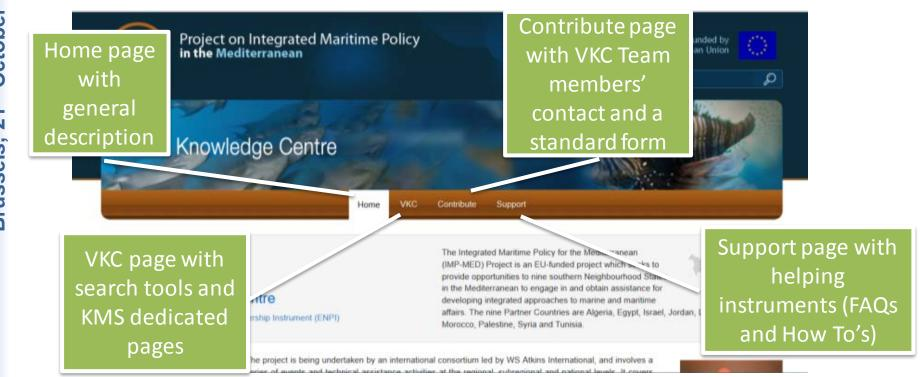
Establishment of the VKC and population with content (general information and inventory)



Testing and comments from PCs, EU MS and EC and on-line publication



Collect feedbacks and maintain the VKC upto-date + include new KMS not previously inventoried



Phase 2: VKC establishment





Completeness of already existing information at present (68 Systems)

Macro-themes	Geogr. coverage	Thematic coverage	Inform. formats
Fisheries/ Marine resources	$\checkmark\checkmark\checkmark$	$\checkmark\checkmark\checkmark$	$\checkmark\checkmark\checkmark$
Aquaculture	$\checkmark\checkmark$	$\checkmark\checkmark\checkmark$	$\checkmark\checkmark\checkmark$
Oceanography	$\checkmark\checkmark\checkmark$	$\checkmark\checkmark\checkmark$	$\checkmark\checkmark\checkmark$
Transport/ shipping	$\checkmark\checkmark\checkmark$	$\checkmark\checkmark\checkmark$	$\checkmark\checkmark\checkmark$
Maritime safety/ surveillance/ security	$\checkmark\checkmark\checkmark$	$\checkmark\checkmark\checkmark$	$\checkmark\checkmark$
Tourism	\checkmark_{\checkmark}	\checkmark	\checkmark
Mineral resources - Oil & Gas	$\checkmark\checkmark$	$\checkmark\checkmark$	$\checkmark\checkmark$
Renewable Energy	$\checkmark\checkmark$	$\checkmark\checkmark$	$\checkmark\checkmark\checkmark$
Telecommunication	$\checkmark\checkmark$	$\checkmark\checkmark\checkmark$	$\checkmark\checkmark$
Scientific Research	$\checkmark\checkmark$	$\checkmark\checkmark\checkmark$	$\checkmark\checkmark$
Biodiversity and Ecosystems	$\checkmark\checkmark\checkmark$	$\checkmark\checkmark\checkmark$	$\checkmark\checkmark\checkmark$
Environment	$\checkmark\checkmark\checkmark$	$\checkmark\checkmark$	$\checkmark\checkmark\checkmark$
Heritage	$\checkmark\checkmark\checkmark$	$\checkmark\checkmark$	$\checkmark\checkmark$
Planning	$\checkmark\checkmark$	$\checkmark\checkmark$	$\checkmark\checkmark\checkmark$
Legislation	$\checkmark\checkmark$	$\checkmark\checkmark\checkmark$	$\checkmark\checkmark\checkmark$
Maritime Stakeholders	$\checkmark\checkmark\checkmark$	$\checkmark\checkmark\checkmark$	$\checkmark\checkmark\checkmark$
Jobs and education/training	\checkmark_{\checkmark}	$\checkmark\checkmark$	√ √
General maritime and Mediterranean info	$\checkmark\checkmark$	$\checkmark\checkmark$	$\checkmark\checkmark\checkmark$

Phase 2: Governance - Hosting options





Organisations approached and interest shown





PAP/RAC

The Coastal Management Centre – UNEP/MAP, Barcelona Convention





Plan Bleu Regional Activity Centre

UNEP/MAP, Barcelona Convention





REMPEC

The Regional Marine Pollution Emergency Response Centre for the Mediterranean Sea – UNEP/MAP, Barcelona Convention





Ufm Secretariat

Union for the Mediterranean





UNEP/MAP

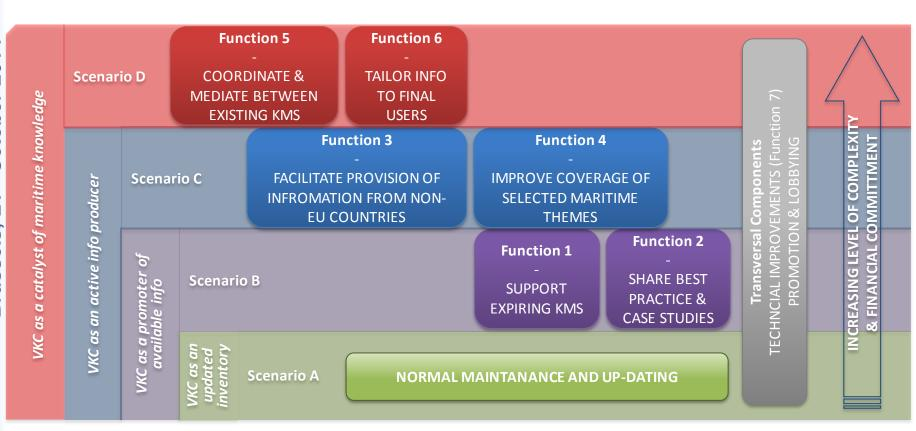
United Nations Environment Program – Mediterranean Action Plan for the Barcelona Convention

VKC: way forward





The proposed scenarios







IMP-MED web site





IMP-MED Project webiste will be maintained functional till the new phase of the project starts in 2015

