

European Atlas of the Seas: Technical developments



11h Steering Committee meeting 17/04/2024





Agenda

1.Achieved and ongoing technical developments

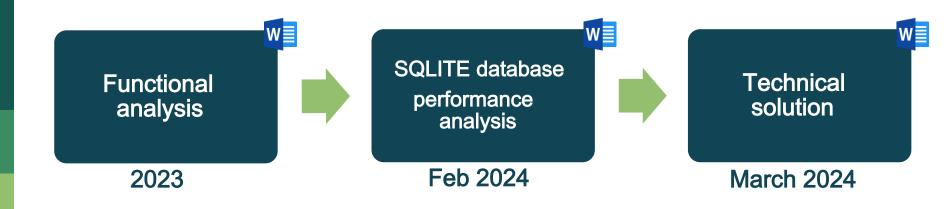
- My maps V2
- Translations
- Maintenance

2. Planned features

April 2024 onwards



My maps V2: "My locations" and "My map notes"

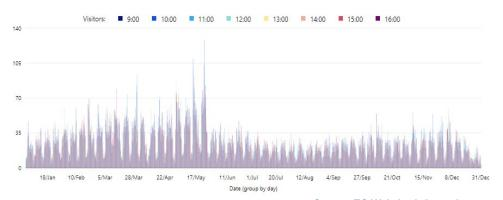




My maps V2: Analysis of SQLITE database

Assess SQLite for "My Maps" tool with upcoming features "My Locations" and "My Map notes"

1. Atlas traffic analysis 2023



Source: EC Web Analytics tool

2023 - Atlas statistics

Average daily visitors: 273 Peak hour users: 60-70

Average visit duration : 1m 39s

Peak traffic : 128 visits/hour

Maximum concurrent Users: 4



My maps V2: SQLITE database analysis

Assess SQLite for "My Maps" tool with upcoming features "My Locations" and "My Map notes"

2. Definition performance test on SQLITE + SpatiaLITE

PARAMETERS:

- **Sizes:** 2 GB, 4 GB, 10 GB, and 20 GB.
- 4, 10, 20, 30, User concurrency: and 60.
- Geometries complexity: Simple and complex geometries



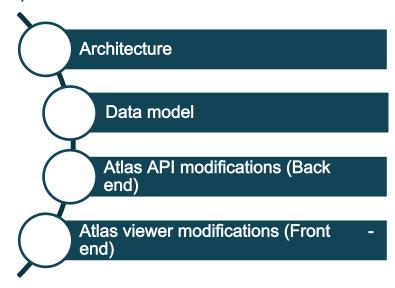
SQLite demonstrated a good performancese for all the tests



My maps V2: Technical solution for "My locations" and "My map notes"

Definition of a document with the technical solution to guide the implementation

Technical solution document with the explanation of:





My maps V2: ongoing tasks

Ongoing task: Database creation

- SQLite Upgrade : Elevate SQLite to the latest version
- SpatiaLite Integration : Embed the SpatiaLite extension
- Data Model implementation as described in the technical solution.

Steps for implementation:







Translations in 24 languages

We keep working to maintain the Atlas translated in 24 languages!

Updated content

Accesibility statement page

December 2023

March 2024



We keep working to improve the Atlas!

Most relevant improvements

- Accessibility improvements
- Addition of an Accessibility Statement webpage
- Update feedback tool
- Legends and thumbnails updates

Bugs

No bugs reported from January 2024!

All releases are tested and reviewed by our UX experts



Agenda

1.Achieved and ongoing technical developments

- My maps
- Translations
- Maintenance

2. Planned features

April 2024 onwards



April 2024 onwards

- My maps V2 implementation
- Mobile version
- Monitoring tool

- Content management
- Translations
- Bug fixing and maintenance
- Minor updates



European Atlas of the Seas: Technical developments



11h Steering Committee meeting 17/04/2024

