

Data management

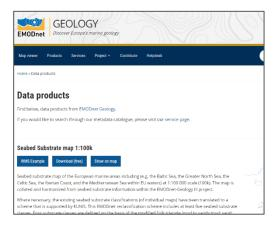
Portal

- Manage and maintain
- Web-GIS and services
- KPI statistics



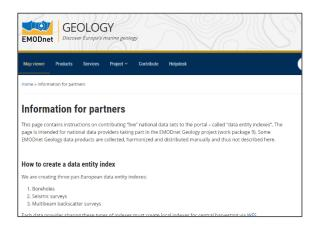
Data product management

- Assist WP-leads
- Store and register
- Publish



Data entity indexes

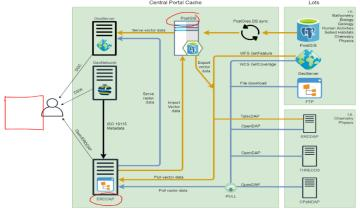
- Harvest
- Harmonize & merge
- Publish



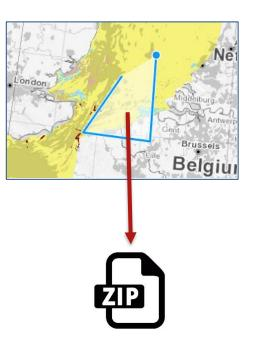
Current focus

Portal migration

Open-source and openstandards Spatial filter download using Web-GIS



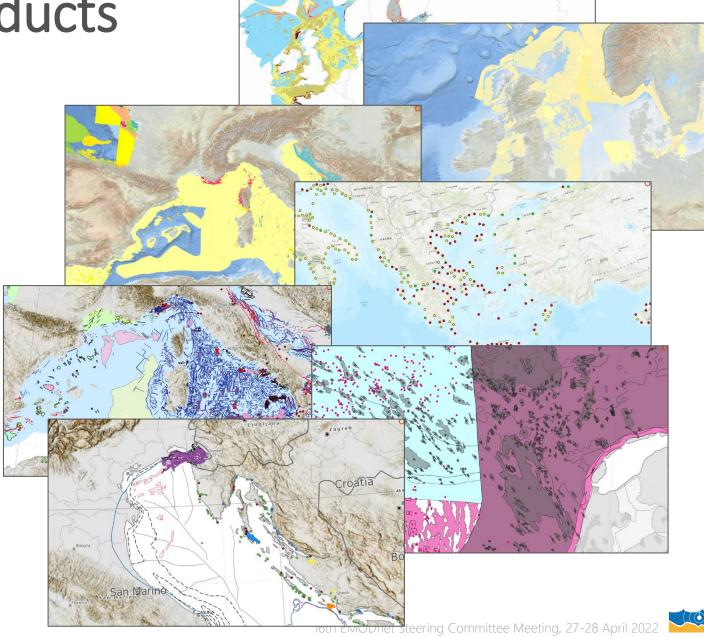




Inventory - Data products



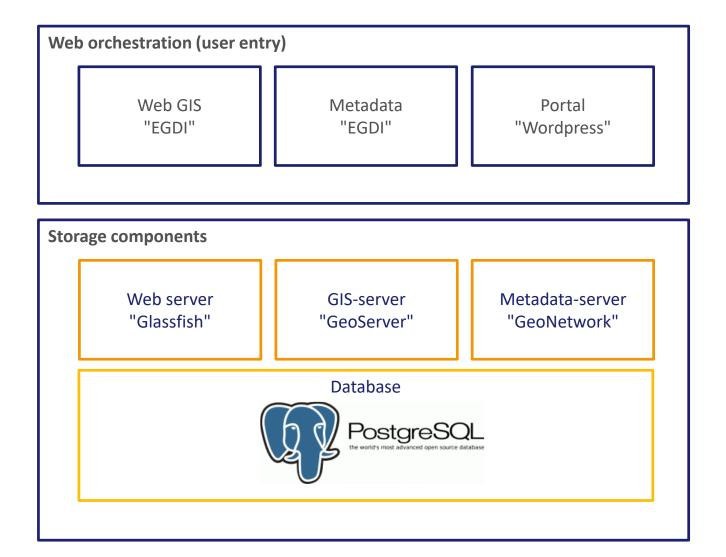
- Seabed Substrate
- Sea-floor Geology
- Coastal Behavior
- Events & Probabilities
- Marine Minerals
- Submerged Landscapes
- Entity indexes



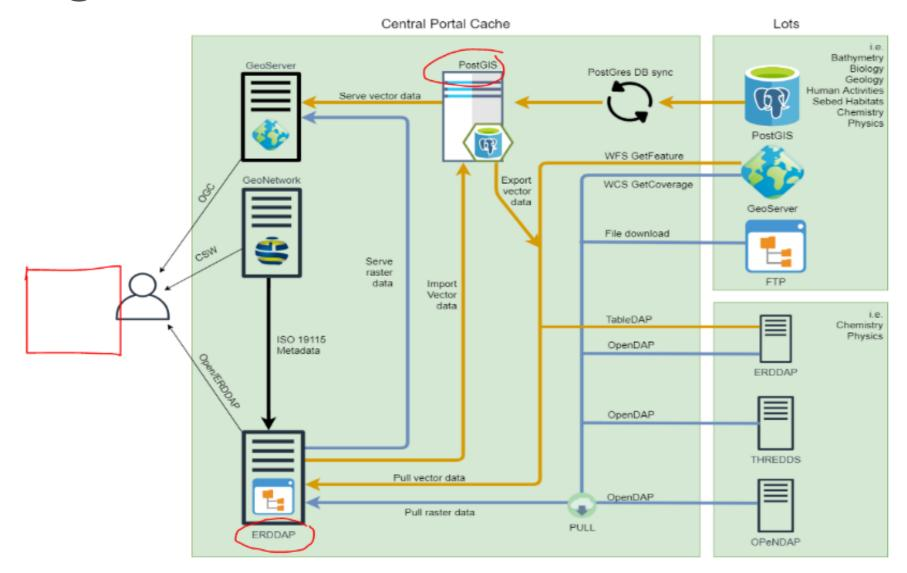




Technical setup (pre-migration)




Post migration



Technical deliverables - this phase

- Test new ways of presenting data
 - 3D models e.g. <u>the EGDI prototype</u>
 - Story maps e.g. <u>this seamount story</u>
- Dynamic legends
 - Less "paper legends" more interpretation guidance
 - Clickable legends
- Portal migration
 - Everything except database, OGC services and web-GIS



emodnet.ec.europa.eu

Your gateway to marine data in Europe