

EMODnet EU Partnerships

15th EMODnet Steering Committee Meeting 8-9 September 2021

EMODnet Secretariat

The European Marine Observation and Data Network (EMODnet) is financed by the European Union under Regulation (EU) No 508/2014 of the European Parliament and of the Council of 15 May 2014 on the European Maritime and Fisheries Fund.

EMODnet: A key contributor of open, free, and trusted integrated data and data products providing marine knowledge for key EU policies, strategies and initiatives





International ocean governance



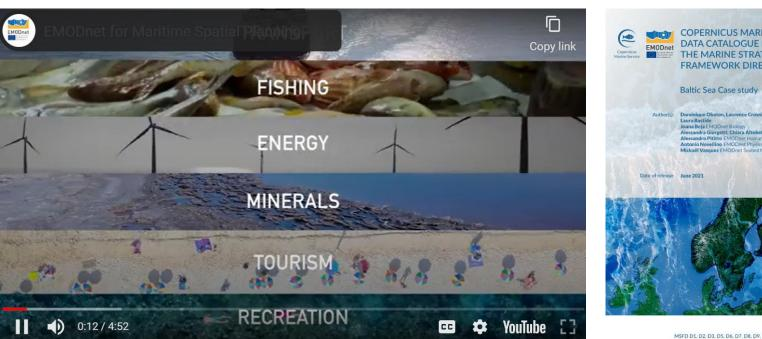
#MyWorldOurPlanet #EUClimatePact







EMODnet: A key contributor of open, free, and trusted integrated data and data products providing marine knowledge for key EU policies, strategies and initiatives



MSFD

COPERNICUS MARINE & EMODNET DATA CATALOGUE FOR THE MARINE STRATEG FRAMEWORK DIRECTIVE

MSFD D1, D2, D3, D5, D6, D7, D8, D9, D10, D11

Birds and Habitats Directive

e.g., EMODnet Seabed Habitats uses Habitats **Directive Annex I habitat** types and EUNIS classification system; supports Member States in Habitats Directive Article 17 reporting; provides metadata and links to gridded Annex I Habitats distribution datasets; Marine Protected Area methodologies.

EMODnet: Providing Open Data, supporting Maritime Spatial Planning - New video and dataset | European Marine Observation and Data Network (EMODnet) (europa.eu)

MSPD

https://emodnet.ec.europa.eu/en /new-catalogue-support-msfdjoint-copernicus-marine-andemodnet-initiative



EMODnet & European Partnerships:



- **EMODnet:** A key EU long-term marine data and knowledge service
- Working in close cooperation with the Copernicus Marine Service
- Federated infrastructure connecting across the marine knowledge value chain: data providers, ocean observation networks e.g.
 EuroGOOS, marine research infrastructures, marine monitoring, industry, civil society; data management initiatives, infrastructures
 & networks at national, regional and European levels
- Close interaction with EU projects
- Close cooperation with Regional Sea Conventions

EMODnet

Copernicus Marine Service (CMEMS) and EMODnet have been collaborating at coordination and operational levels for some time, as two key, long-term marine data initiatives of the **European Union**.

MARITIME FORUM

veen EMODnet and CMEM

Observation and Da

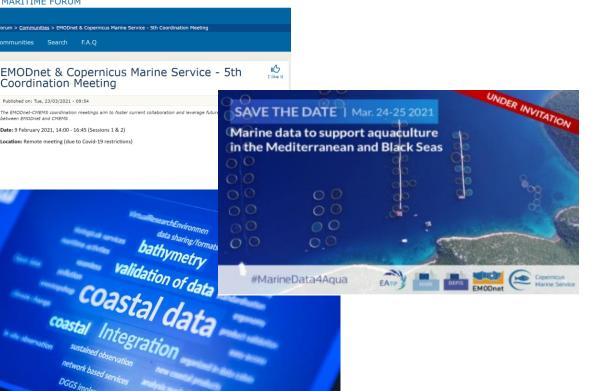
- **Regular Coordination meetings**
- Strategy and operational dialogue \bigcirc

EMODnet & Copernicus Marine Service - 5th Coordination EMODNET themati ssembly aroups Meeting | Maritime Forum (europa.eu)

Joint meetings on topics of interest

- **Coastal Issues** \bigcirc
- Marine Data for Aquaculture \bigcirc







Copernicus



Copernicus Marine Service (CMEMS) and EMODnet have been collaborating at coordination and operational levels for some time, as two key, long-term marine data initiatives of the European Union.

EMODnet Physics – CMEMS: MoU since 2016

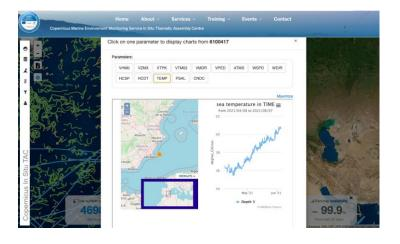
- **Complementary datasets**, products and services
- Joint actions on common users/stakeholders
- Mutual provision of data products and services

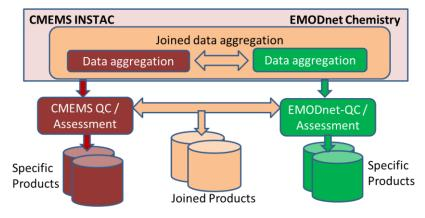
EMODnet Chemistry – CMEMS: MoU since 2019

- o exchanging metadata and data
- sharing and enhancing quality controls
- o developing joint products

Other thematic dialogues are ongoing and expanding









EMODnet and Copernicus Marine Service A Joint Portfolio for the Marine Strategy Framework Directive



Gathering EMODnet & Copernicus marine data products in the Baltic sea (released 9 June 2021)

Achieved thanks to fruitful collaboration between EC DG Defis, CMEMS, EC DG MARE, EMODnet

Next steps : test the fit – for - MSFD purpose & enlarge to all European Seas





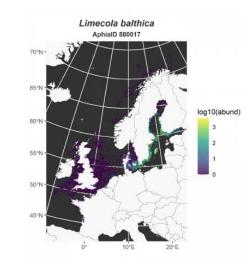
https://emodnet.ec.europa.eu/en/new-catalogue-support-msfd-joint-copernicus-marine-and-emodnet-initiative

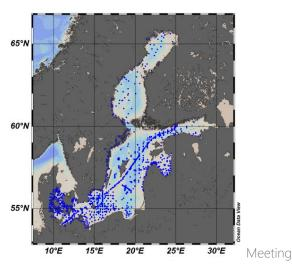
MSFD D1, D2, D3, D5, D6, D7, D8, D9, D10, D11

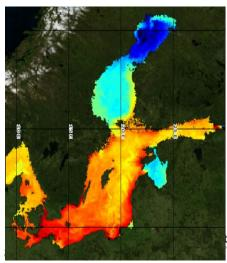
Habitat











Joint Use Cases







SOUR Bateane Bands and Forecasting System	Overview + Add map Distances Layers : Adjust map	🗢 Map permalink 🕅 🧏 Speed units				lo	n: 12.8600 lat: 42.5486	3 🧳 Update in 1	13:05 👔 About	Daj
Current deployments										
Deployment name 🔺			200 C							
∃ Glider		*				and a				
SOCIB_SCB-ENL-SCI-PUB_CANALES_20210517_sdeep						- * · · · · · · · ·				
SOCIB_SCB-ENL-SCI-PUB_GIRONA_20210308_sdeep0										
	-		Layers							
) Profiler drifter				0	0.4	T	11 - 1		and an and all a	
SOCIB_ENL_CANALES_NOV2020_SCB-ARVORI007			Layer	Opacity	Date	Time	Minimum value	Maximum value		
SOCIB_ENL_CANALES_AUG2020_SCB-ARVORI005		Con	🗌 🚯 EMODnet - b	athymet	N/A	N/A	N/A	N/A	N/A	
SOCIB_ENL_CANALES_AUG2020_SCB-ARVORI006		5	🗌 🌖 EMODnet - is	sobaths	N/A	N/A	N/A	N/A	N/A	
SOCIB_EXT_EARISE_MAR2020_SCB-ARVORI008			П 🚯 ЕТОРО1-ы	athumatr	N/A	N/A	N/A	N/A	N/A	
BIEO-ARVORL001_SOCIB_ENL_Canales_Jul2019	-									
SOCIB_ENL_Argo_JUL2017_SCB-ARVORI003_BluefinT			🗌 🗍 OSM - Open	street m	N/A	N/A	N/A	N/A	N/A	
SOCIB_ENL_CANALES_FEB2017_SCB-ARVORI002			🗌 🕤 ESRI - Ocea	n basem 🧰 🗍	N/A	N/A	N/A	N/A	N/A	
Surface drifter			SOCIB - HF	Radar I	2021-05-21	▼ 00:00:00.000	Z 👻 0	0.4	rainbow	
SOCIB_ENL_CANALES_MAY2021_SCB-SVPB015										
SOCIB_ENL_CANALES_MAY2021_SCB-SVPB014			🗋 🕤 SOCIB - WM	OP - For	2021-05-21	▼ 00:00:00.000	Z 🍸 0	\$ 2	rainbow	
B SOCIB_ENL_CANALES_FEB2021_SCB-SVPB012	-	A A	📙 📋 socib - WM	OP - For	2021-05-21	▼ 00:00:00.000	Z 💙 13	\$ 23	rainbow	
Completed deployments		' 	□ ① CMEMS - M	TEOER	2021-05-20	▼ 00:00:00.000	Z ¥ 281	300	1 ant 20	_
Deployment name 🔺		▶	U U CMEMO-M		2021-05-20	• 00.00.000	2 • 201		\$ sst_36	
8 Glider			🗌 🚯 CMEMS - AV	ISO - Sa	2021-05-21	▼ 00:00:00.000	Z 🍸 -0.4	0.4	rainbow	
Profiler drifter		A	🗌 🚯 CMEMS - AV	ISO - Se	2021-05-21	✓ 00:00:00.000	Z 💙 -20	\$ 100	ainbow	_
H Research Vessel			4							•
-			A Disalalman The infe	matter and date to be the	and the last descent section. Manual			teed Mikint surger of		
Surface drifter	-		its reliability within the lim	mation provided here is believ its of present knowledge, no re	esponsibility can be accepted	by those involved in its of	compilation or publication f	or any consequential	loss or damage arisin	ing from
8 Turtle	,	•	delivery of data and produ	ta should not be used for navig acts is not guaranteed.						
	- 6		The numerical outputs are developmental, stages an	e an preliminary product and n d may be incorrect.	ot to be used for emergency	planning or decisions inv	olving the safety of human	life and property. The	e results are in prelimi	rinary,
	le l		••••••••••••••••••••••••••••••••••••							
	4									
Filter deployments										
Status: Active Completed All										
	Additional information									
Platform Glider			Point density	Last N days	Actions and links					
Platform Glider	Deployment name	Deployment date Last call time								
Platform Gilder types: Profiler drifter				5 🗘 /8	Actions and links -	🔍 🗙				
Platform Gilder types: Profiler drifter Research Vessel	Deployment name SOCIB_SCB-ENL-SCI-PUB_CANALE	2021-05-17 17:00:00 2021-05-21 03:04:15 (0	days, 08 hours a	5 🗘 /5	Actions and links -					
Platform Gilder ypes: Profiler drifter	Deployment name	2021-05-17 17:00:00 2021-05-21 03:04:15 (0	days, 08 hours a	5 \$ 15 30 \$ 174	Actions and links • Actions and links •					
Platform Gilder types: Profiler drifter Research Vessel	Deployment name SOCIB_SCB-ENL-SCI-PUB_CANALE	2021-05-17 17:00:00 2021-05-21 03:04:15 (0 2021-03-08 11:00:00 2021-05-21 10:11:52 (0	days, 08 hours a							

SOCIB Deployment Application (Dapp) multiplatform viewer enriched with Copernicus Marine and EMODnet data layers

Benefits for users:

SOCIB Dapp is a free and open tool for operational decision support. Data are displayed thanks to Copernicus Marine service and EMODnet. This information helps to foresee risks (i.e strandings) and opportunities (i.e eddies) and reconfigure accordingly and in quasi real time existing deployments (modifying sampling intervals, parking depths, navigation waypoints, etc).



Joint Workshops

Two workshops were jointly organised on "Marine data to support aquaculture" in regional seas, co-organised by the European Aquaculture Technology and Innovation Platform (EATIP), EMODnet, Copernicus Marine Service and the EC (DG MARE and DG Defis)

- 20-21 October 2020 (for the North Atlantic) and;
- March 25-25 2021 (for the Mediterranean and Black Seas)

The workshops brought together aquaculture practitioners, administration/governance at a national level and marine data service experts to explore opportunities and applications for marine environmental Open Access Data to support **the aquaculture sector**.



#MarineData4Aqua

EATH

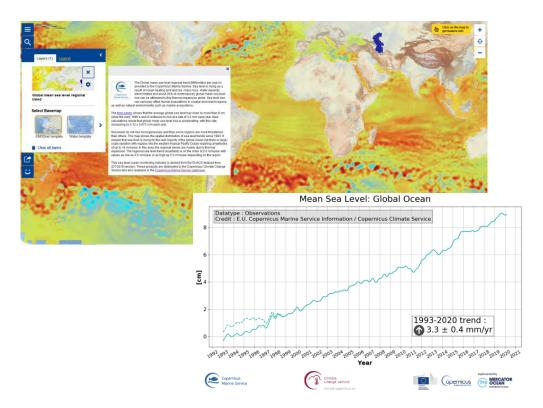


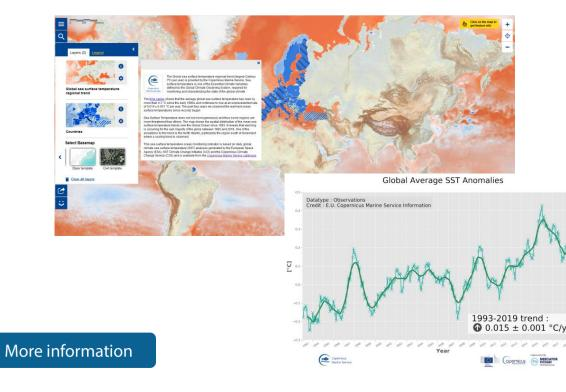
Copernicus Indicators and the European Atlas of the Seas: A tool for wider society engagement, powered by EMODnet





Global Sea Surface Temperature Trend







INTERNATIONAL

EMODnet and the EU Data Landscape

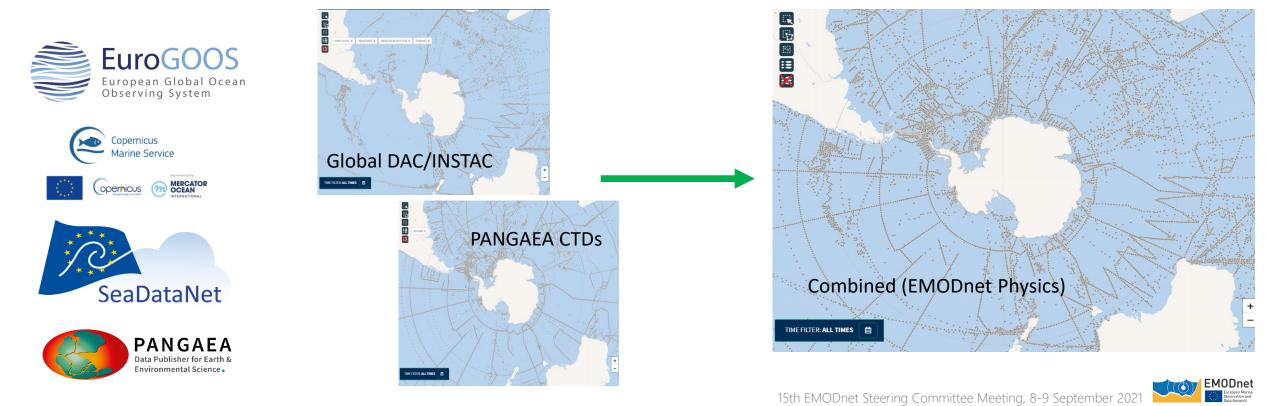
EMODnet has a number of key partnerships across the EU Data Landscape, including a long-standing collaboration and MoU with Copernicus Marine Service, and key operational data flows and co-operations with marine research infrastructures (see ENVRI community, and more), data infrastructures e.g. SeaDataNet and e-infrastructures.





EMODnet and the EU Data Landscape

EMODnet has a number of key partnerships across the EU Data Landscape, including a long-standing collaboration and MoU with Copernicus Marine Service, and key operational data flows and co-operations with marine research infrastructures (see ENVRI community, and more), data infrastructures e.g. SeaDataNet and e-infrastructures.



EMODnet and Marine Research Infrastructures

EMODnet's ongoing and expanding co-operations with marine research infrastructures include coastal ocean observation, multidisciplinary fixedpoint open ocean platforms, Argo floats, research vessels, biological and biodiversity observations, carbon observations (including at a global level with SDG 14.3.1), river observations and the land-sea interface.



15th EMODnet Steering Committee Meeting, 8-9 September 202

EMODnet and Regional Sea Conventions

Interactions and collaborations on:

- optimising data flows from national efforts into the EU data services
- Raising visibility and providing expert advice on EMODnet data and services, to increase the use and impact of EMODnet data and data products in RSC reporting

......"the collaboration with EMODnet [e.g., MoU with EMODnet Chemistry] has been an effective mechanism for exchange of data from the Black Sea pollution database and EMODnet contributed to the 5 years annual reportstate of Marine Environment of the Black Sea, one of the most important scientific publications of the Black Sea Commission." Iryna Makarenko, Black Sea Commission, speaker, EMODnet Open Conference 2021

UNEP-MAP Mediterranean Sea Quality Status Report (QSR) 2023: Initial dialogue with EMODnet Chemistry and the EMODnet Secretariat and opportunities for wider thematic input (Meeting, 2 September 2021) Cluster 1- Pollution and marine litter Ecological Objectives, and common and candidate indicators: EMODnet Chemistry Cluster 2: Biodiversity and non-indigenous species: EMODnet Biology? & EMODnet Seabed Habitats? Cluster 3: Coast and Hydrography 2 Ecological Objectives: EMODnet Bathymetry?





Mediterranean Action Plan Barcelona Convention







EMODnet and EU projects

Expert technical input and advice, infrastructure, data ingestion services and open access data and data products for web-based open science for European – funded research and innovation projects, many of which are international in partnerships e.g. ocean observation, pan-Atlantic research etc, offering opportunities to strengthen marine research data ingestion into EMODnet from a wider diversity of data providers including the international research community, marine and maritime industry and more.





EMODnet and the EU marine knowledge value chain

EMODnet also works closely with other European initiatives to strengthen the marine data and wider knowledge value chain, including on Joint Programming, marine science-policy interface and information exchange, knowledge transfer and communication.







EMODnet and the EU blue economy

EMODnet works closely with marine and maritime industry in Europe and beyond, including private sector representatives on the EMODnet Associated Partnership Scheme, the EC Marine Knowledge Expert Group, wider European Associations and European Technology Platforms, and many more, in collaboration with Copernicus Marine Service for joint use cases, workshops and more.



Ocean Observation and Marine Data for × the Blue Economy

STAKEHOLDERS WORKSHOPS

13:15-14:30

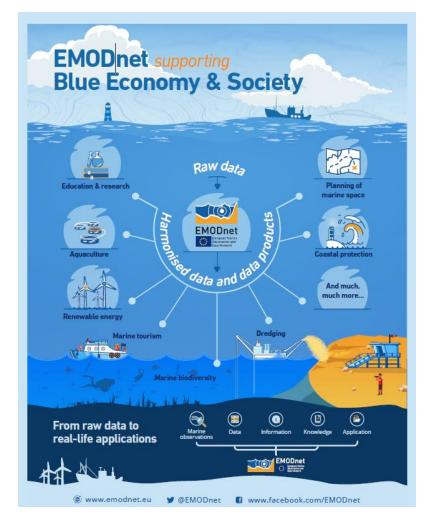
- Virtual session on Zoom
- 🖀 503 participants signed up for this session

DESCRIPTION:

For EMD Den Helder we have selected 20 high-quality workshops. They will run in parallel in 5 time slots. This slot includes 4 virtual workshops taking place on Zoom.

>> We are pleased to announce you that the registration for the fourth **parallel virtual** workshop at this slot, on the theme of Ocean Observation and Marine Data for the Blue Economy, is open !

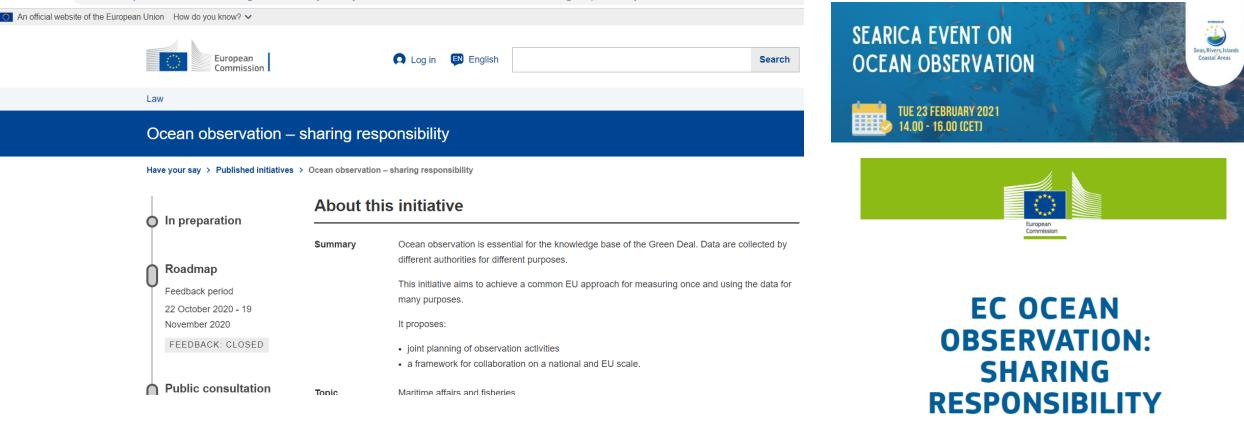
It is organized by the European Marine Observation and Data Network (EMODnet) Secretariat.





EMODnet and European Ocean Observation

← → C 🔒 ec.europa.eu/info/law/better-regulation/have-your-say/initiatives/12539-Ocean-observation-sharing-responsibility_en



Report & Community Recommendations from the virtual event on 18 June 2021






Funded by the European Union





15th EMODnet Steering Committee Meeting, 8-9 September 2021





emodnet.ec.europa.eu

Your gateway to marine data in Europe