



What is the European Atlas of the Seas?

- A digital interactive learning tool
- Stunning marine maps and interactive oceanic information covering a wide range of popular marine topics
- 285 interactive map layers and possibility to create custom maps
- All information and maps are easily accessible: no need to create an account
- Maps are available in the 24 official languages of the European Union
- Maps can be quickly printed, shared and embedded in presentations





What topics are covered in the European Atlas of the Seas?







Sea bottom



















Behind the Atlas...

- The European Atlas of the Seas is an initiative of the Directorate General for Maritime Affairs and Fisheries (<u>DG MARE</u>) of the European Commission
- It is managed by the European Marine Observation and Data Network (EMODnet) Secretariat, which is financed by the European Union, since 2017. EMODnet is a network of organisations working together to observe the sea and to make the marine data collected freely available and interoperable.



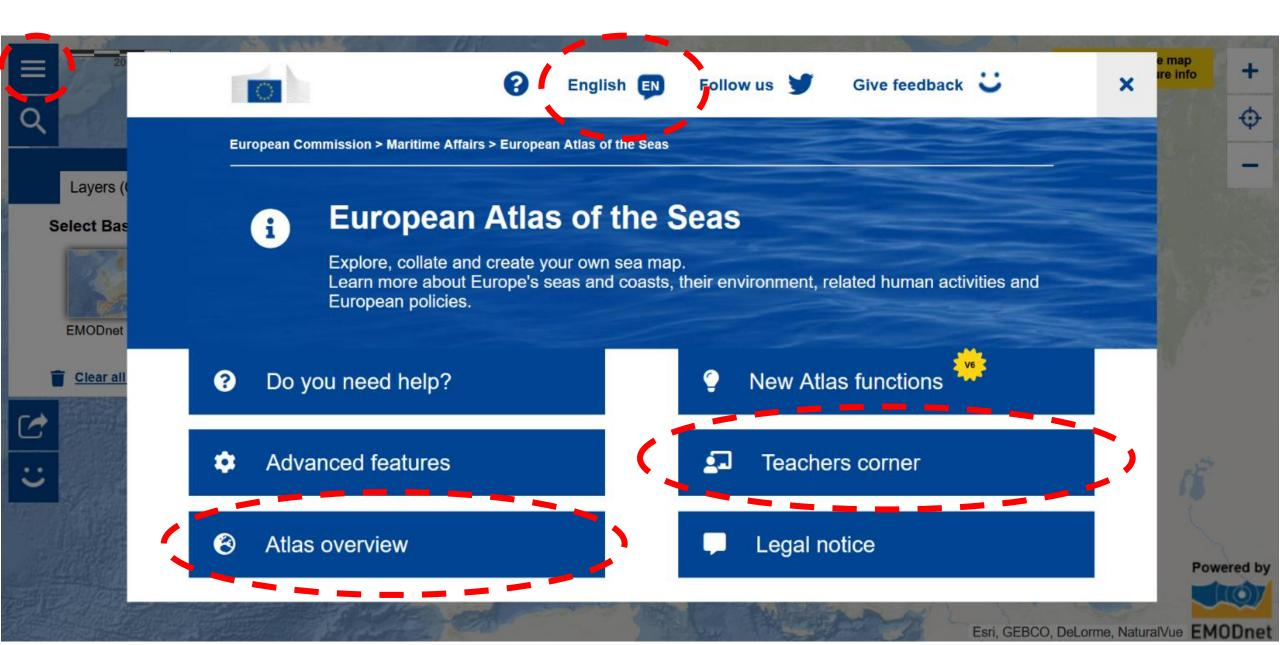


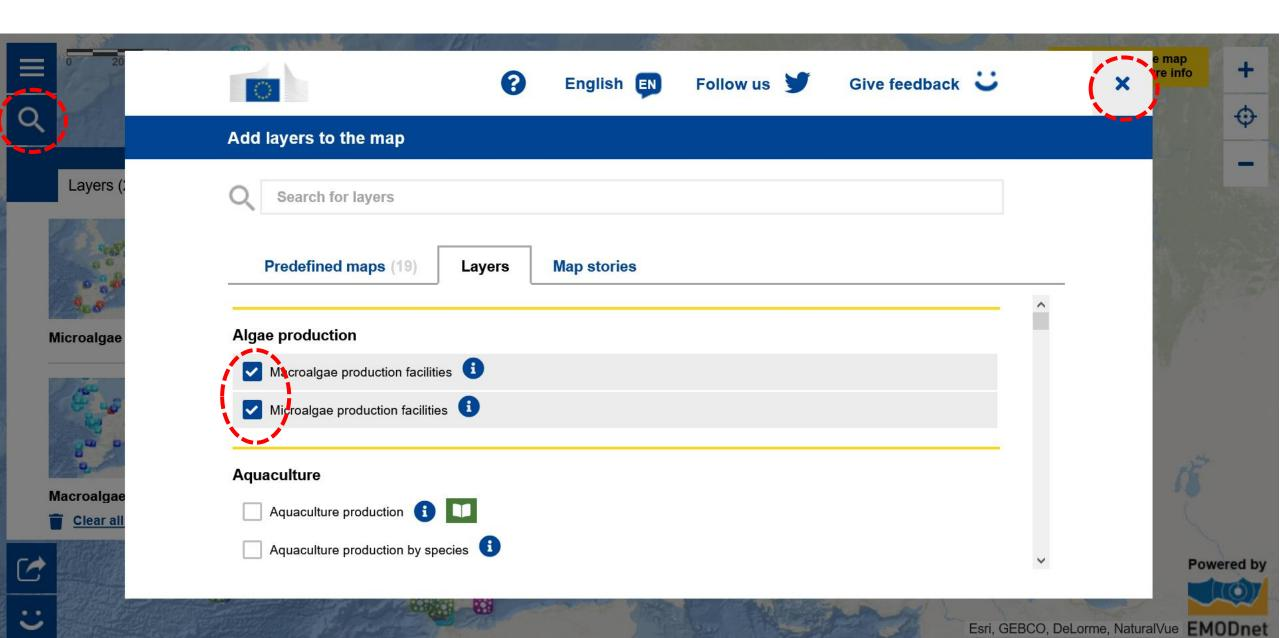
Where does the data come from?

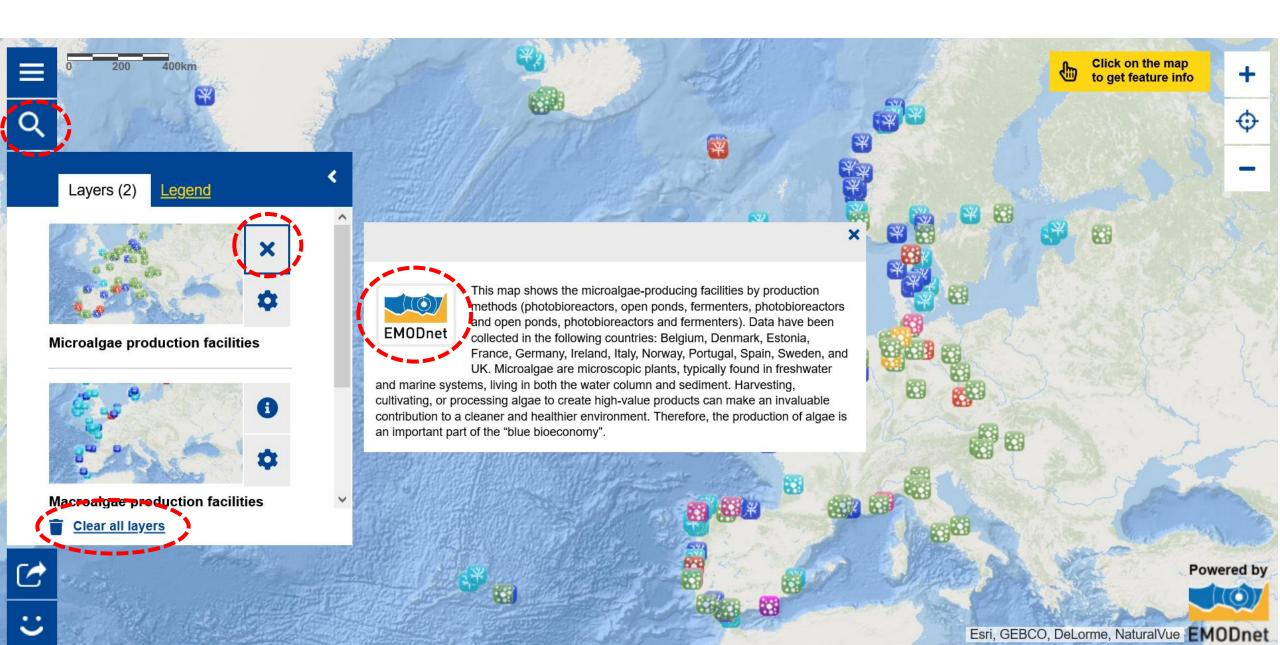
- European Commission, Directorate General for Maritime Affairs and Fisheries (<u>DG MARE</u>)
- Other services of the European Commission
- The European Marine Observation and Data Network (EMODnet)
- The <u>European Environmental Agency</u>
- Eurostat
- Copernicus Marine
- Joint Research Centre
- •

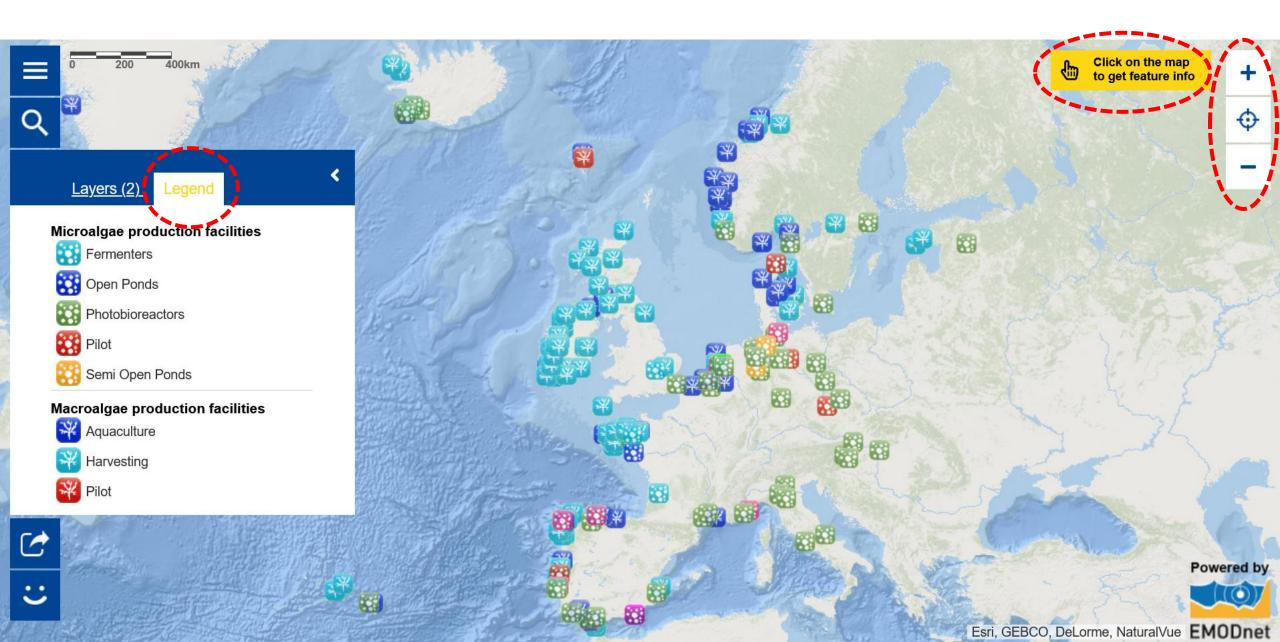




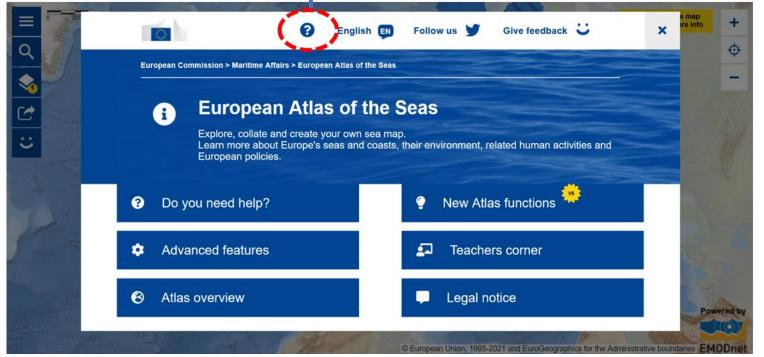








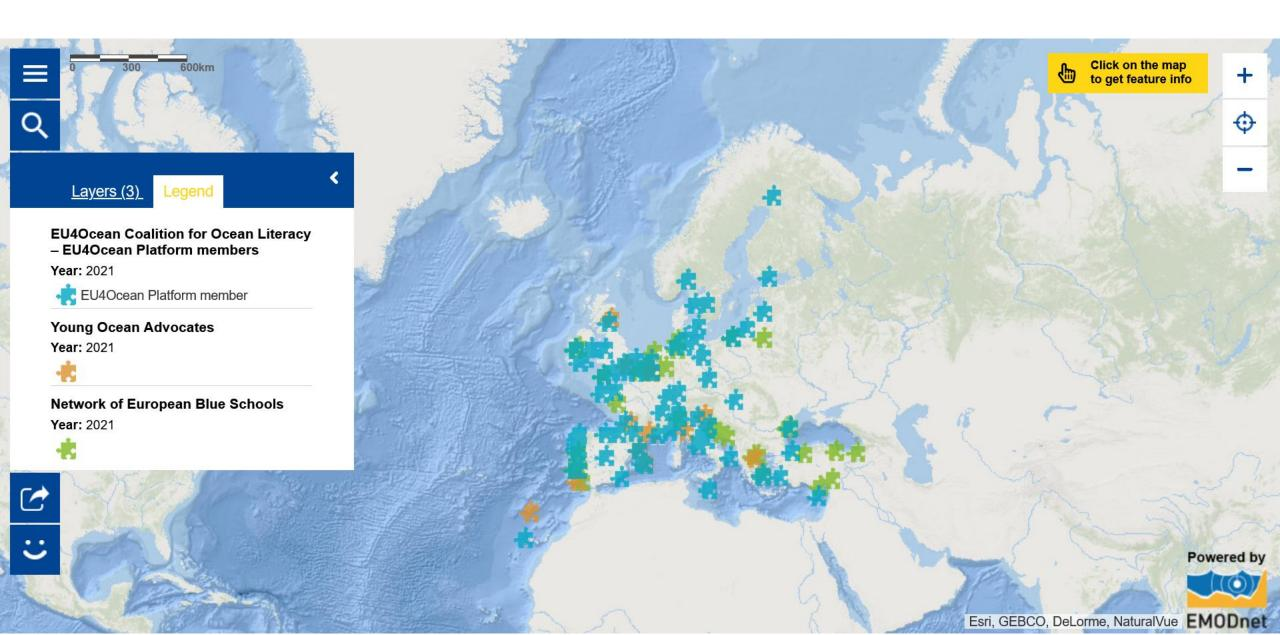


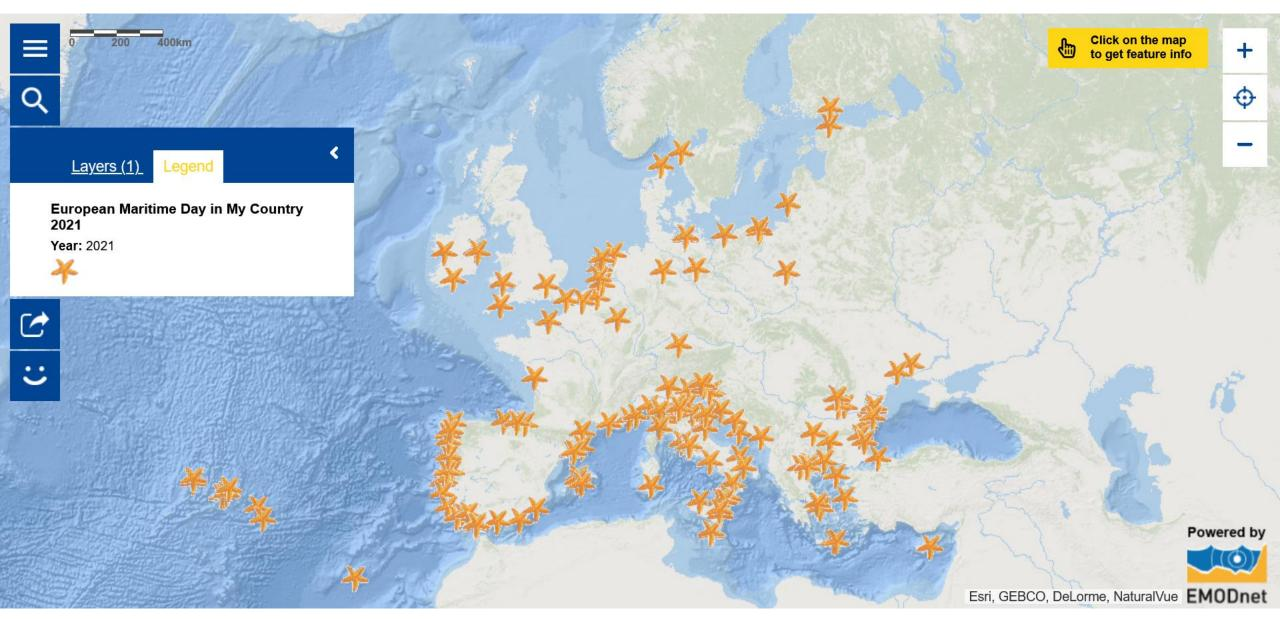




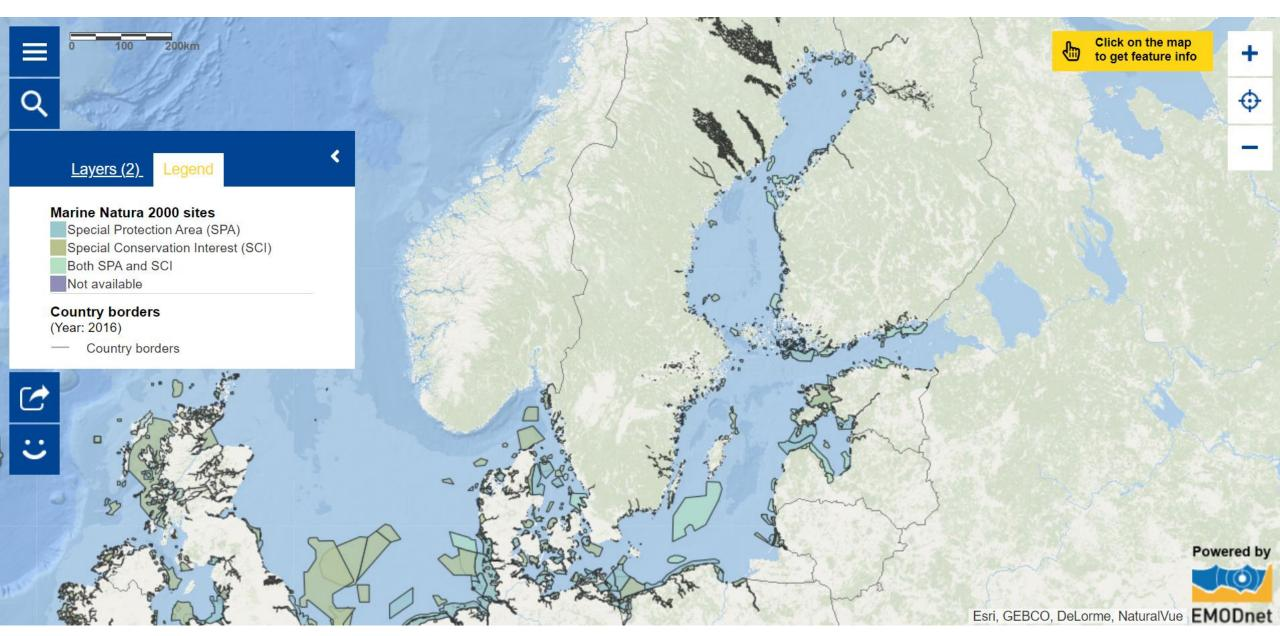


Ocean Literacy – EU4Ocean Coalition

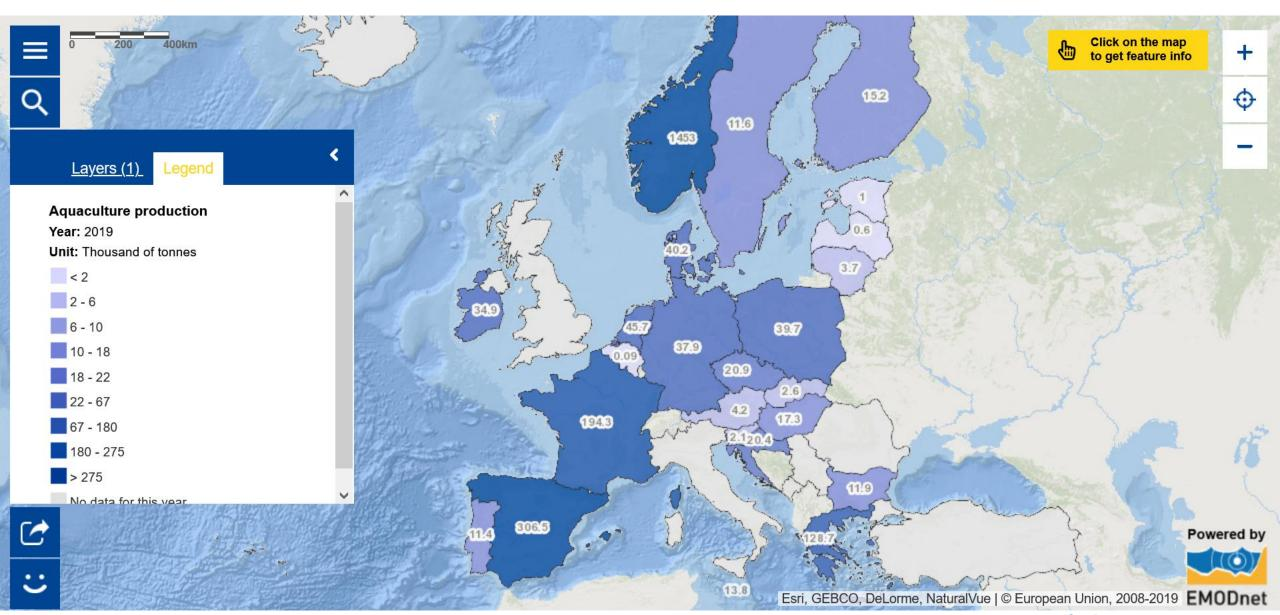




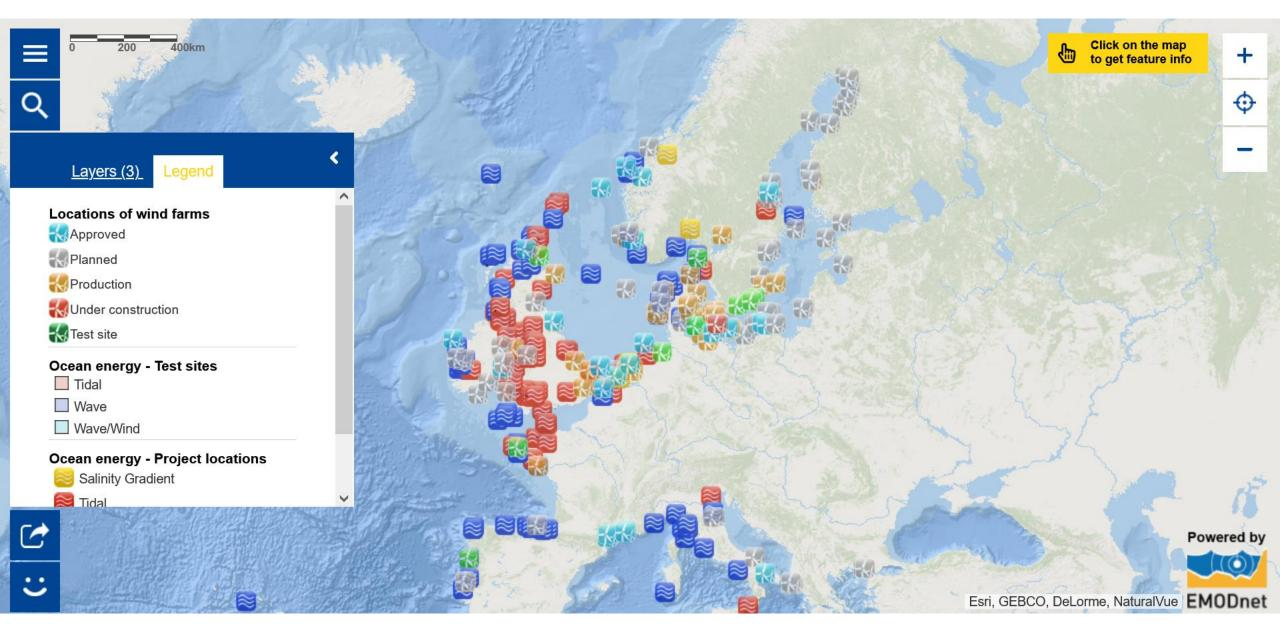
www.european-atlas-of-the-seas.eu



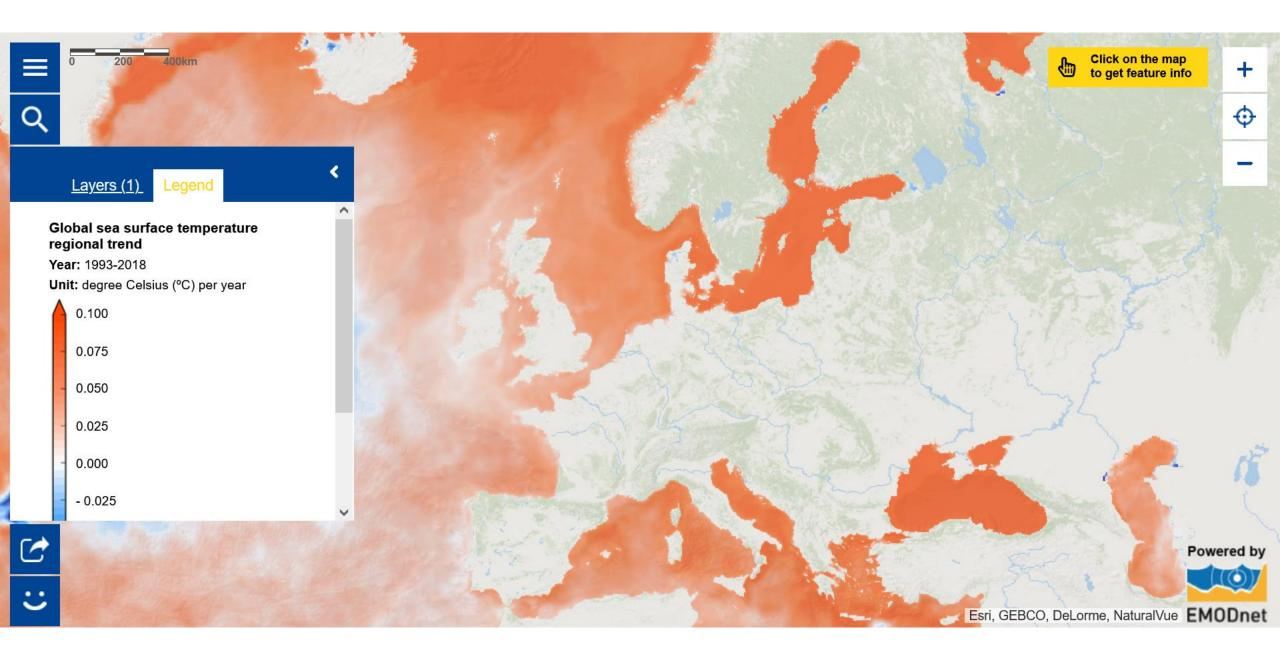
www.european-atlas-of-the-seas.eu



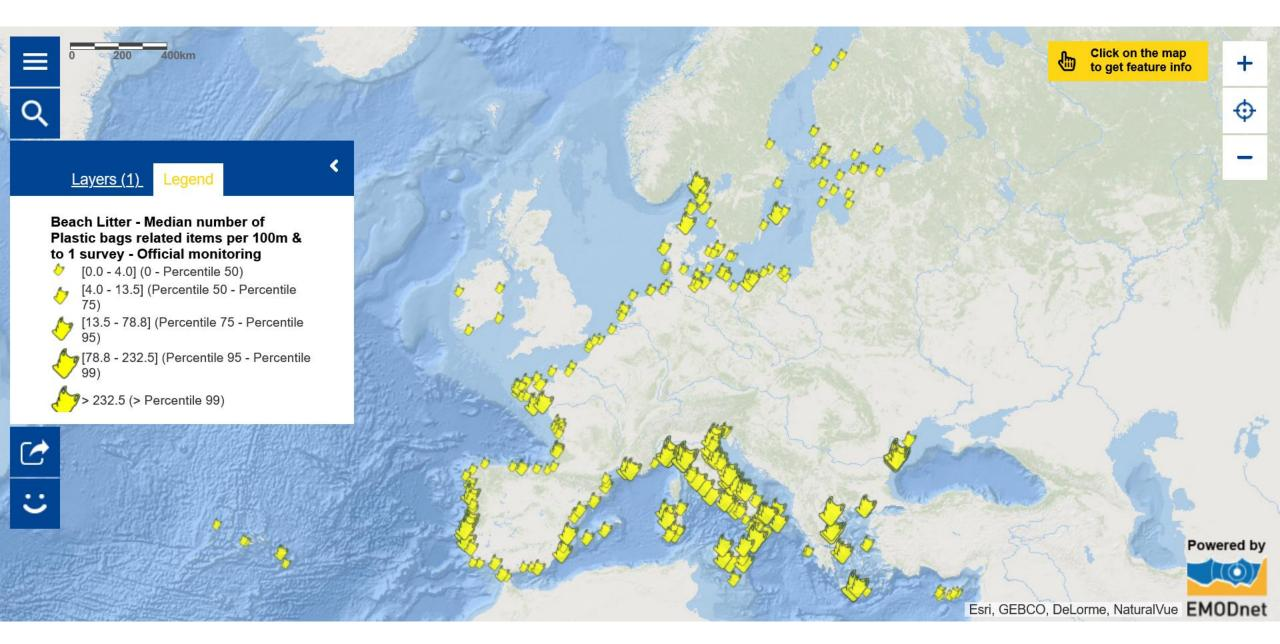
www.european-atlas-of-the-seas.eu



www.european-atlas-of-the-seas.eu

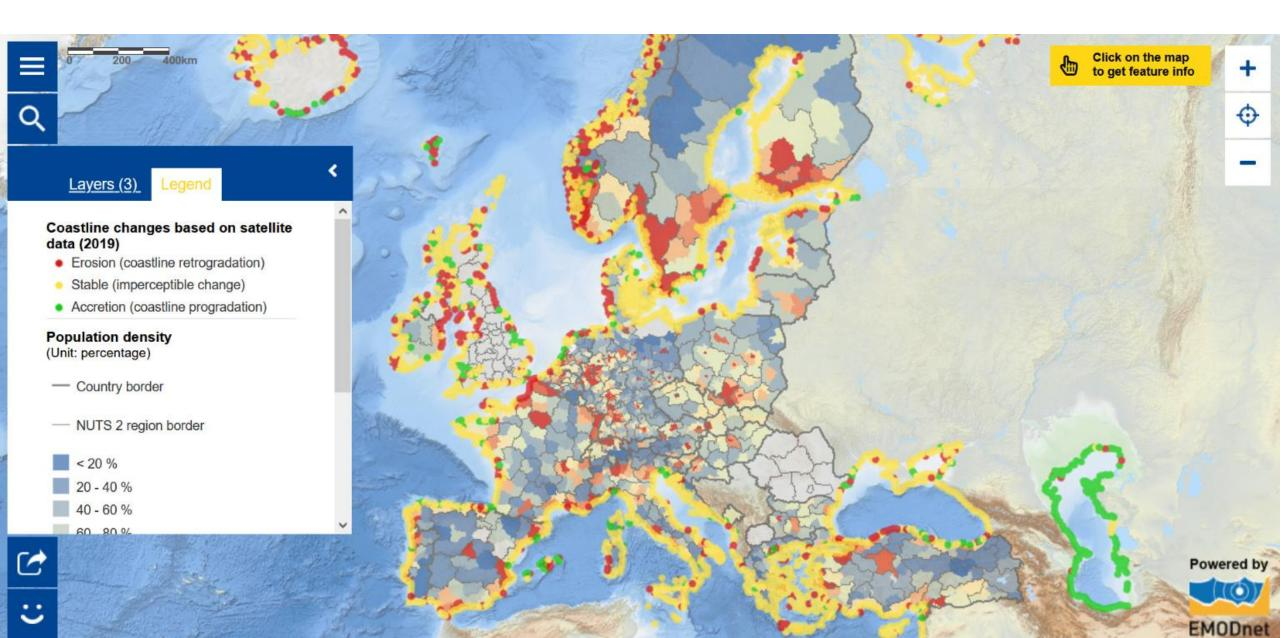


www.european-atlas-of-the-seas.eu



www.european-atlas-of-the-seas.eu

What can we learn from combining layers?



The European Atlas of the Seas, under the responsibility of the EMODnet Secretariat, pledges to further promote and expand open access to maps covering a wide range of marine topics to the benefit of ocean literacy, education and sustainable development of our ocean, seas and coasts.

www.european-atlas-of-the-seas.eu

#MakeEUBlue

#ExploreYourOcean









nathalie.van.isacker@emodnet.eu

A 1/ F-0



