




upporting Implement	ation of MSP in the Celtic Seas		SIMCelt-C1-C1.2.2-					
Marine Renewable E	nergies: selection of datasets							
Theme	Layers	Area	Producer	SDI	Inspire metadata	Diffusion	Openne	
Wind energy	Wind Farms	Europe	EMODnet Human activities	EMODnet Human activities	yes	WFS	Oper	
Wind energy	Wind Lease Sites	Scotland	The Crown Estate	Marine Scotland NMPi	No	WMS	Oper	
Ocean energy	an energy Ocean energy facilities		EMODnet Human activities	EMODnet Human activities	yes	WFS	Oper	
Ocean energy Galway Bay 1/4 Scale Wave Energy Tes Atlantic Marine energy full scale test si		Ireland	Marine Institute	Ireland's Marine Atlas	Yes	WMS	Oper	
Ocean energy	Wave lease Sites Tidal Lease Sites	Scotland	The Crown Estate	Marine Scotland NMPi	No	WMS	Оре	
Wind & ocean energies	OSPAR Offshore Renewable Energy Developments	Europe	OSPAR Commission	OSPAR Data Portal	Yes	WFS	Share	
	Table 9	- Marine Renew	able Energies: selection of data	sets				
ssets	Barrie	ers		Action needed	1			
 Some data harmonisation work already initiated with EMODnet Human activities project and OSPAR commission Data partly comes from SIMCelt partner 		Some datasets only viewable on MSDI and not available by web services (ex: Wales) Heterogeneity in data models, object						
which will m updates to dat	ake it easier to provide asets.	types, licencing, etc between the different sources.						
	EUROPEAN COMMISSION	AFFAIRS AND	Addressi	patial Planning Confere ng Land-Sea Interactior , Malta – 15 & 16 June 2	1s 🌒		opean P Platfc	







Supporting Ir	nplementation o	f MSP in the Celtic Seas		SIMCelt-C1-	-C1.2.2-D4			
vpes of ha	bitats: selectior	n of datasets				turning		
	Theme	Layers	Area	Producer	SDI	Inspire- compliant	Diffusion	Openness
	Habitats	EUSeaMap2 (2016) Broad-Scale Predictive Habitat Map	Europe	EMODnet Habitats	EMODnet Habitats	Yes	WMS	shared
		Τα	ble 4 - Types o	f habitats: selection of d	atasets			
ssets		Barrie	ers		A	ction neede	ed	
	reference laye	er for the whole •	Limit of co maps	nfidence of modelle	d habitats	• No ac	tion neede	d
		ROPEAN COMMISSION	FAIRS AND FI	Addre	e Spatial Planning ssing Land-Sea Ir n's, Malta – 15 & 1	teractions		European MSP Platfe



pportin	g Implementatio	n of MSP in the Celtic Seas		SIMCelt-C1-C	1.2.2-D4			
nderwa	iter cultural he	ritage: selection of datasets						
	Theme	Lavers	Area	Source	SDI	Inspire Metadata	Diffusion	0
	Wrecks	Epaves et obstructions	France	Shom	data.shom.fr	Yes	WMS	Openness Shared
	Wrecks	Infomar seabed survey shipwrecks	Ireland	INFOMAR Project	Marine atlas	Yes	WFS	Open
	Wrecks	Losses Vessels designated as Controlled Sites under the Protection of Military Remains Act 1986	Scotland	RCAHMS	Marine Scotland NMPi	No	WMS	Shared
	Sites of Interest	Historic Marine protected areas World heritage sites	Scotland	Historic Environment Scotland	Marine Scotland NMPi	No	WMS	Shared
		Table 17 - U	nderwater cul	tural heritage: selection	of datasets			
sets		Barriers			Actio	on neede	d	
		s from SIMCelt partner • [yal: Each layer has	its own	No act	ion plan det	fined yet
	nicn will make pdates to datase		ymbology	MAR I				
u	puaces to datase			WMS layers com er: white backgroun				
					••			
		EUROPEAN COMMISSION			itime Spatial Planr ddressing Land-Se			Europ MSP





15

