

What is the European Atlas of the Seas?

- A digital interactive learning tool
- Stunning marine maps and interactive oceanic information covering a wide range of popular marine topics
- 285 interactive map layers and possibility to create custom maps
- All information and maps are easily accessible: no need to create an account
- Maps are available in the 24 official languages of the European Union
- Maps can be quickly printed, shared and embedded in presentations





What topics are covered in the European Atlas of the Seas?







Sea bottom









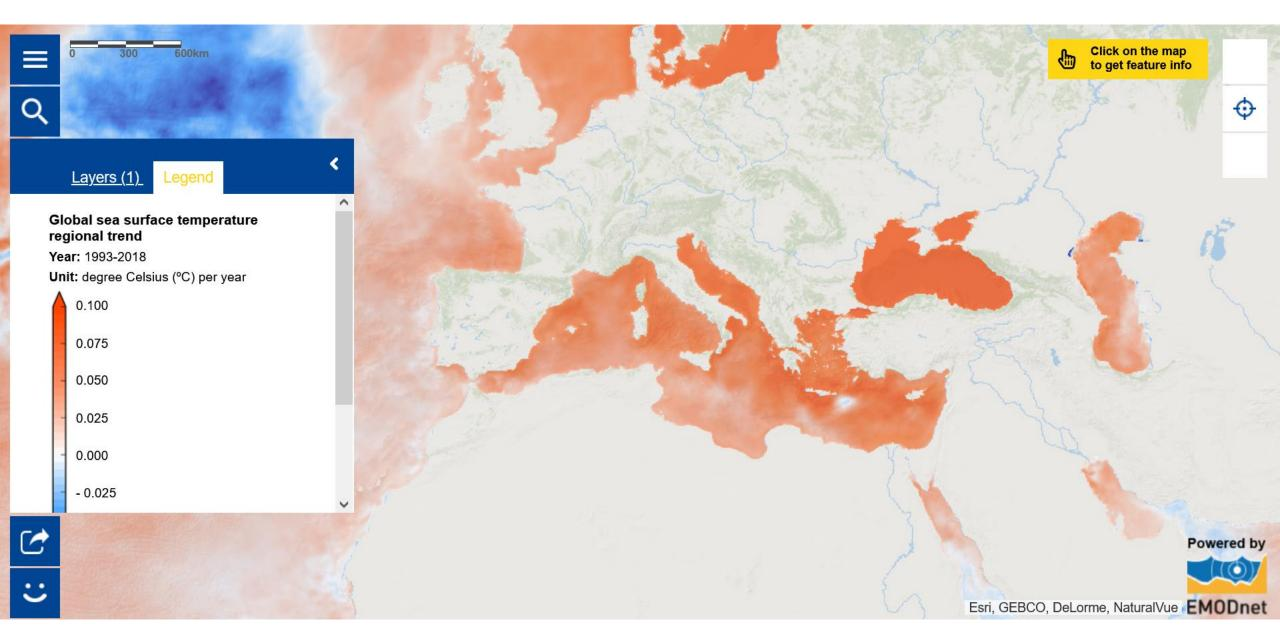




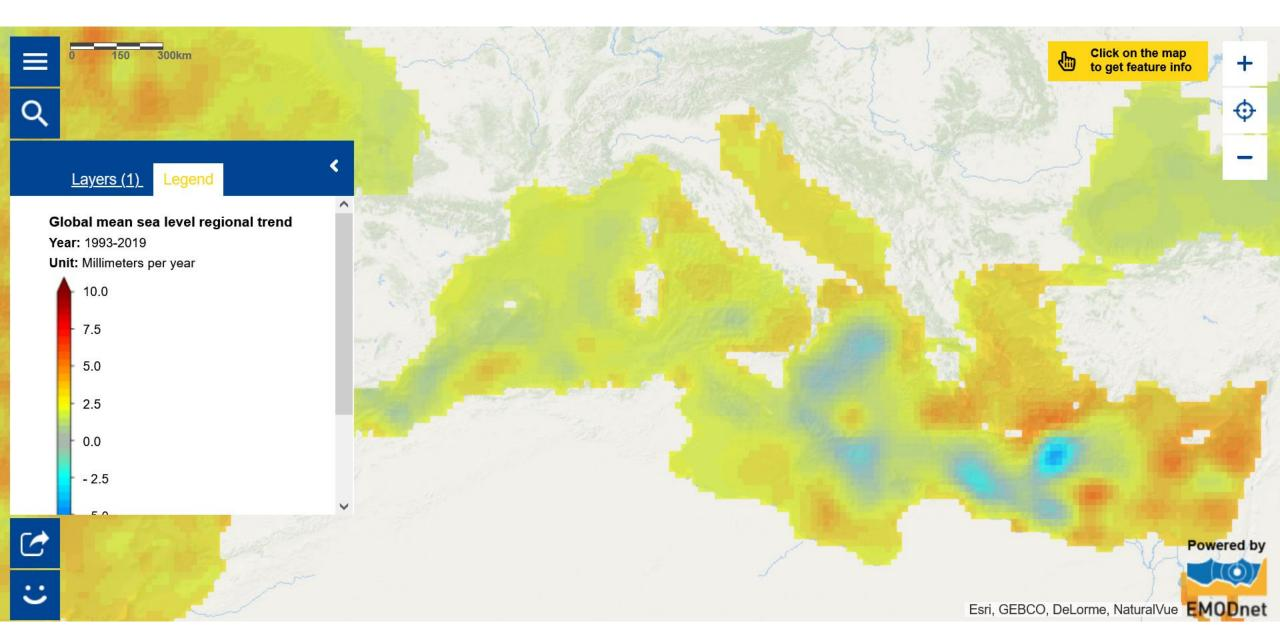






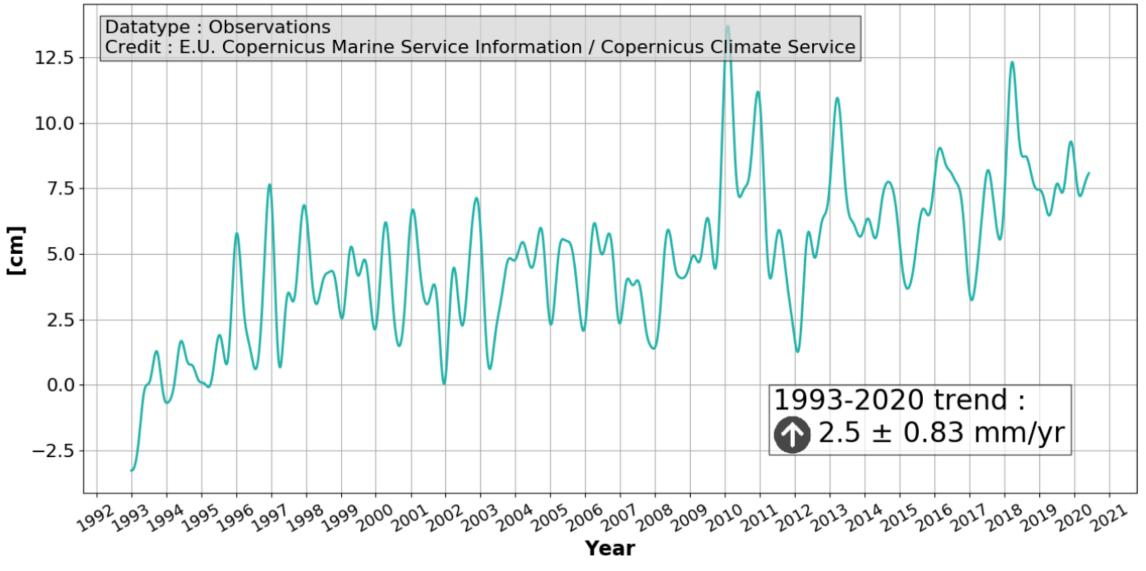


www.european-atlas-of-the-seas.eu



www.european-atlas-of-the-seas.eu

Mean Sea Level: Mediterranean Sea



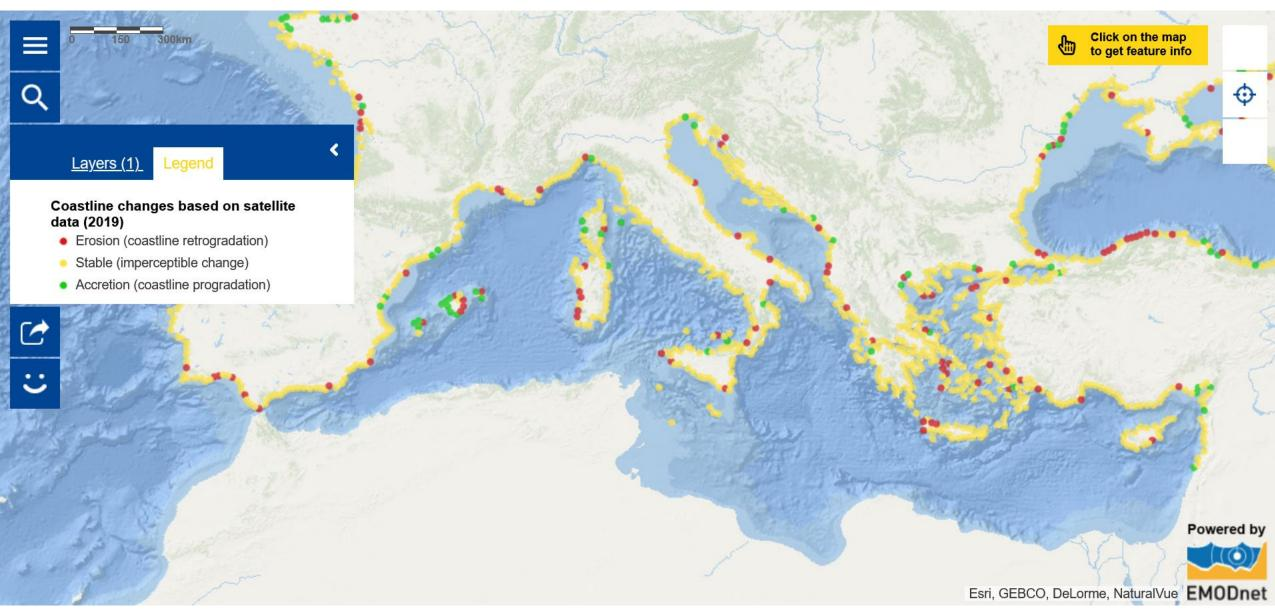




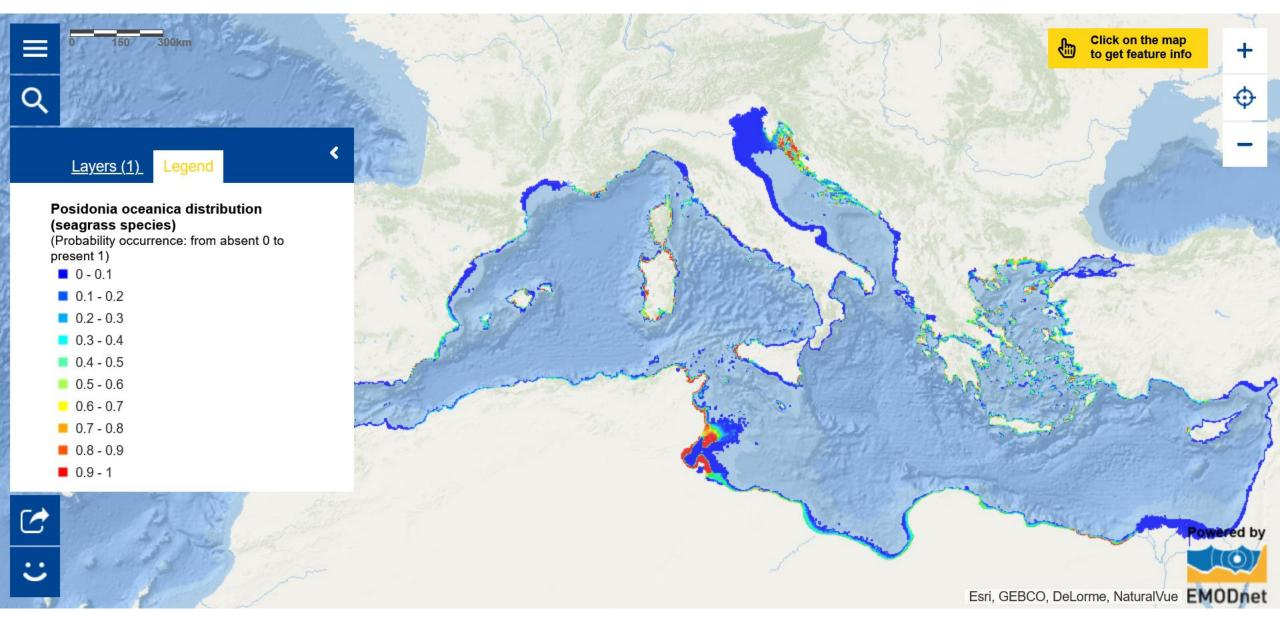




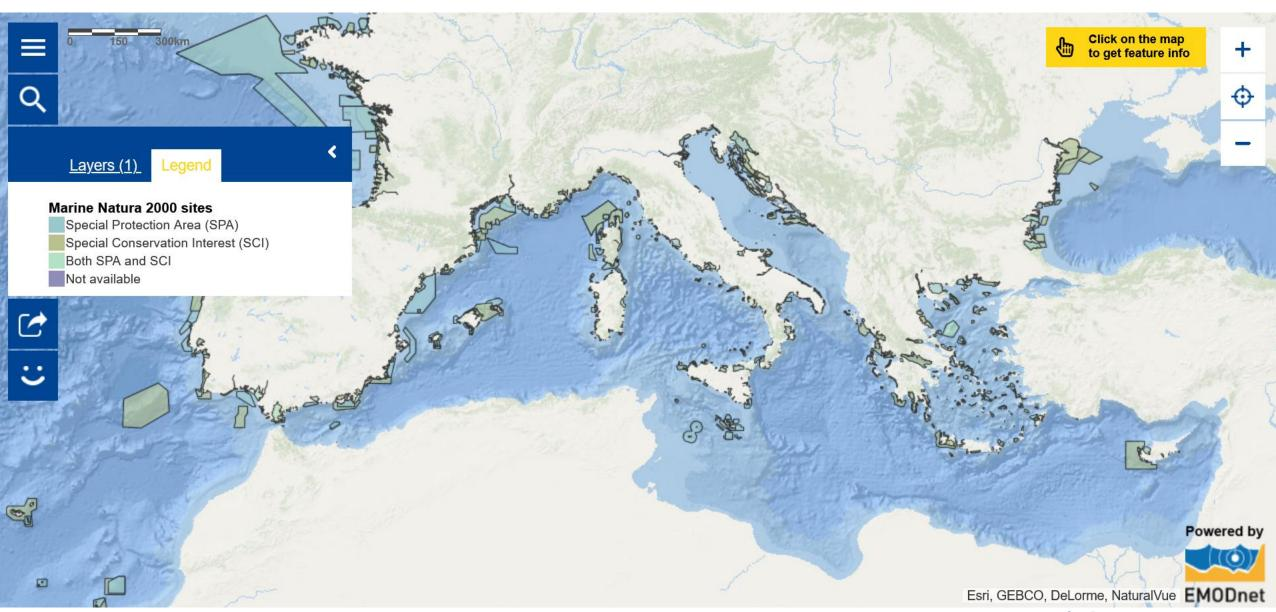





www.european-atlas-of-the-seas.eu



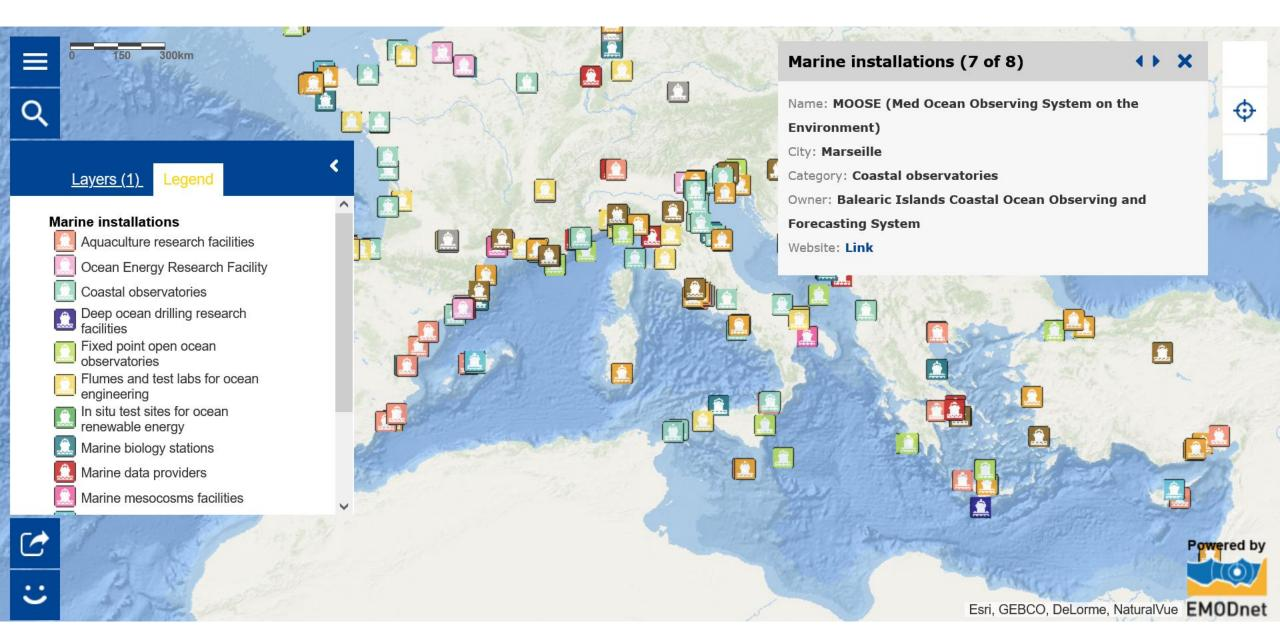
www.european-atlas-of-the-seas.eu



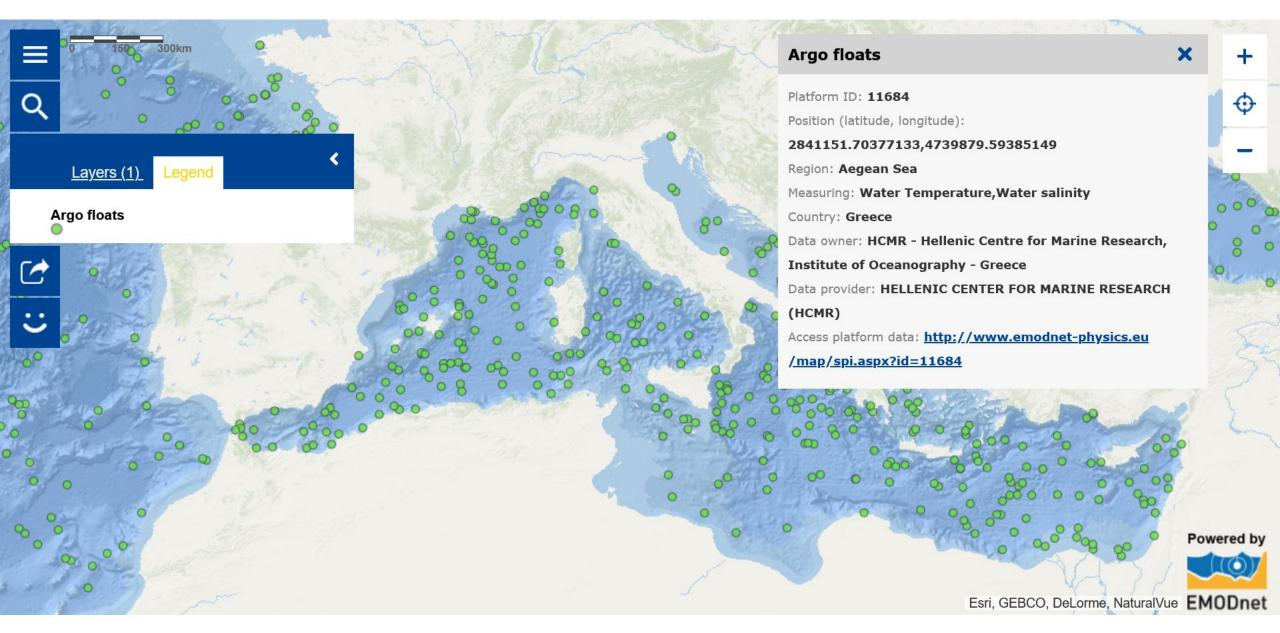
www.european-atlas-of-the-seas.eu



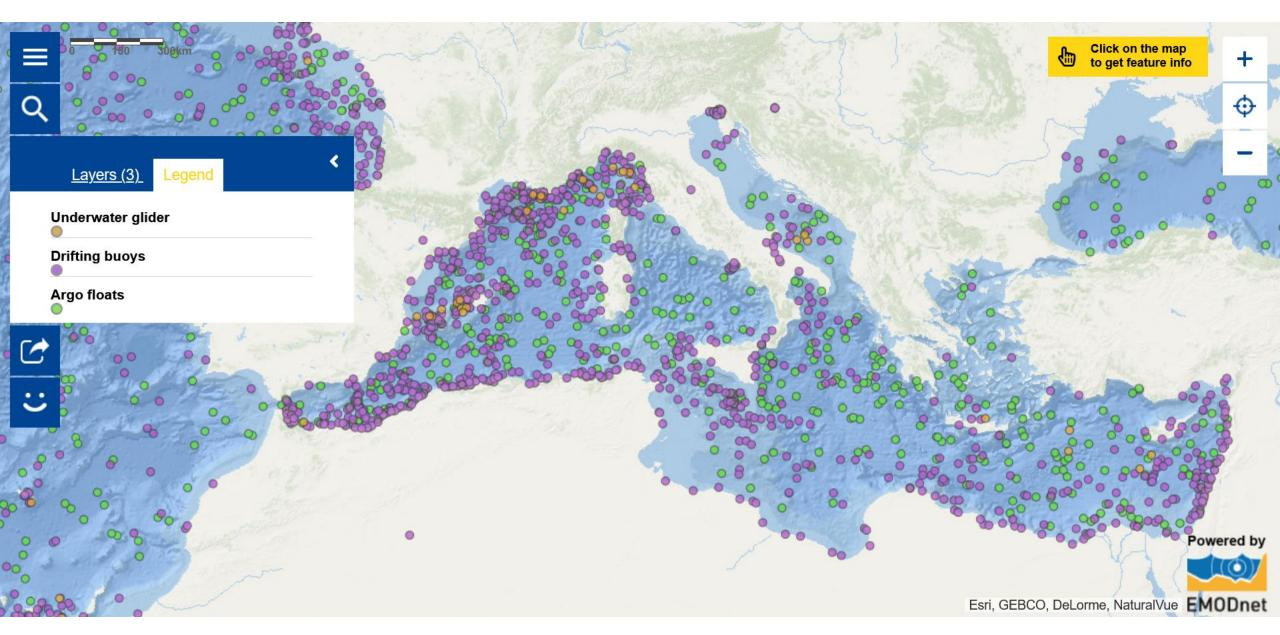
www.european-atlas-of-the-seas.eu



www.european-atlas-of-the-seas.eu

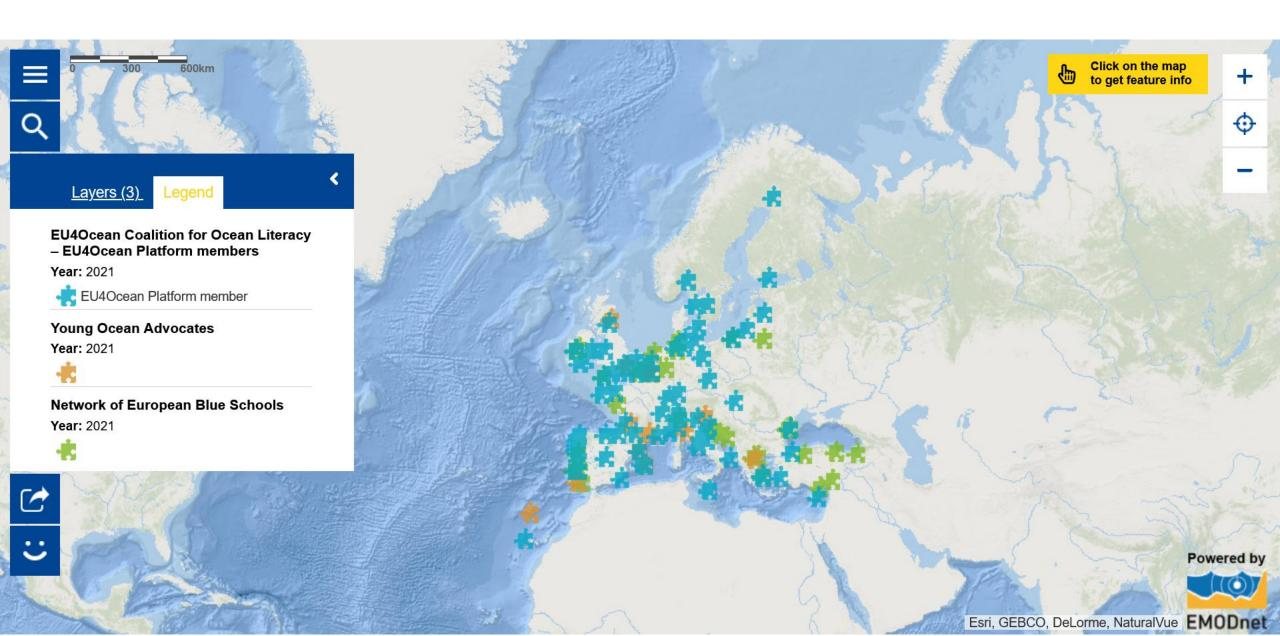


www.european-atlas-of-the-seas.eu



www.european-atlas-of-the-seas.eu

Ocean Literacy – EU4Ocean Coalition – www.eu-oceanliteracy.eu



Ocean Literacy - EU4Ocean Coalition - www.eu-oceanliteracy.eu



Behind the Atlas...

- The European Atlas of the Seas is an initiative of the Directorate General for Maritime Affairs and Fisheries (<u>DG MARE</u>) of the European Commission
- It is managed by the European Marine Observation and Data Network (EMODnet) Secretariat, which is financed by the European Union, since 2017. EMODnet is a network of organisations working together to observe the sea and to make the marine data collected freely available and interoperable.



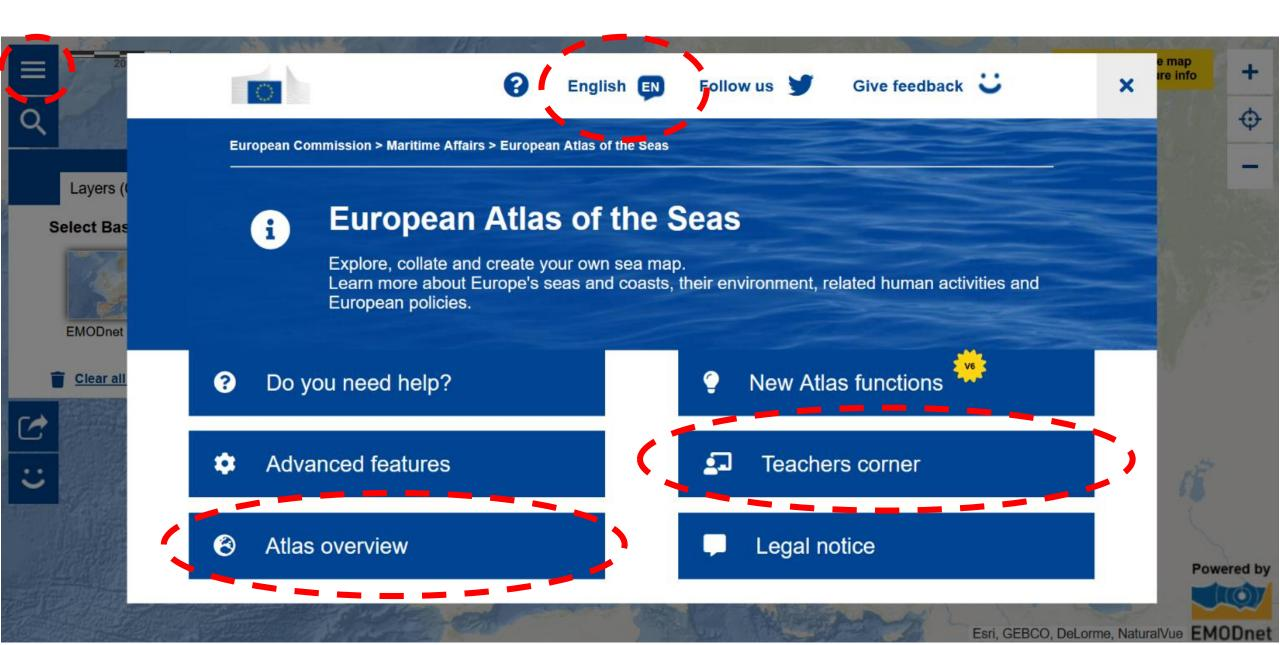


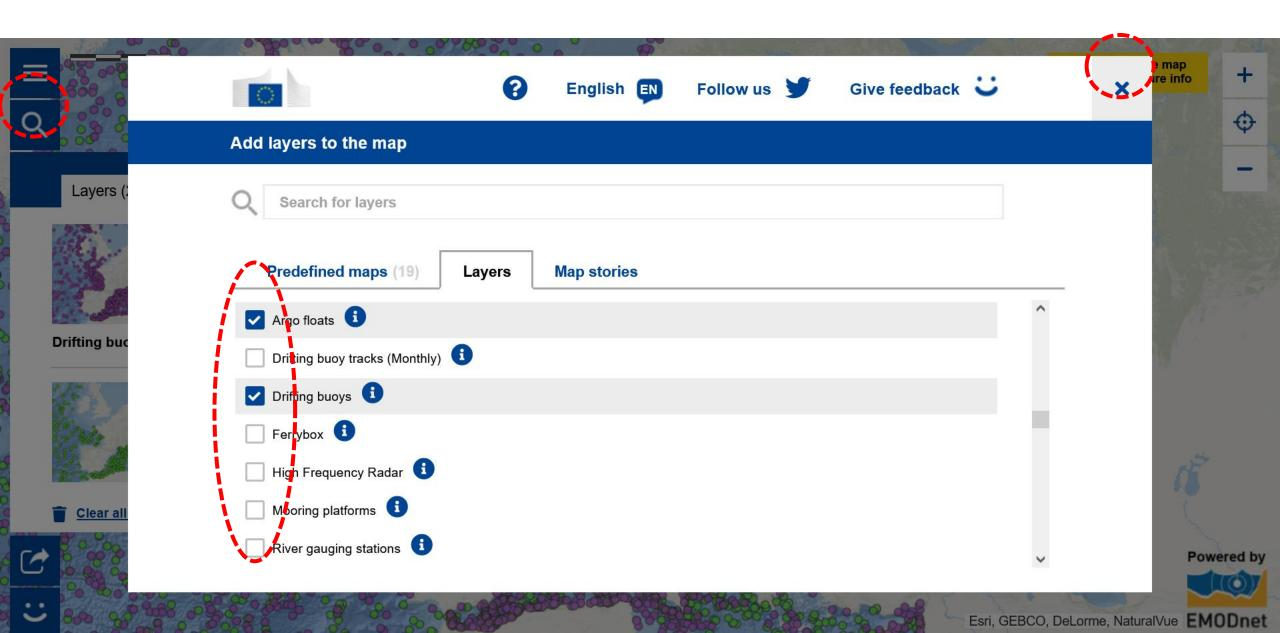
Where does the data come from?

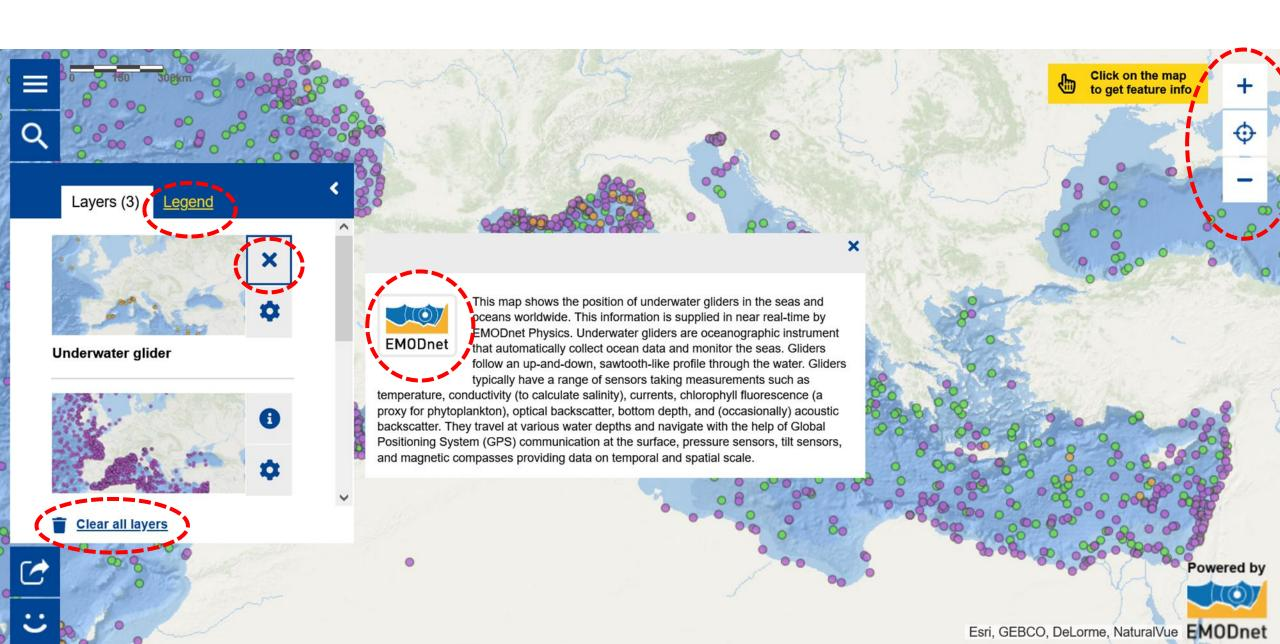
- European Commission, Directorate General for Maritime Affairs and Fisheries (<u>DG MARE</u>)
- Other services of the European Commission
- The European Marine Observation and Data Network (EMODnet)
- The <u>European Environmental Agency</u>
- Eurostat
- Copernicus Marine
- Joint Research Centre
- •

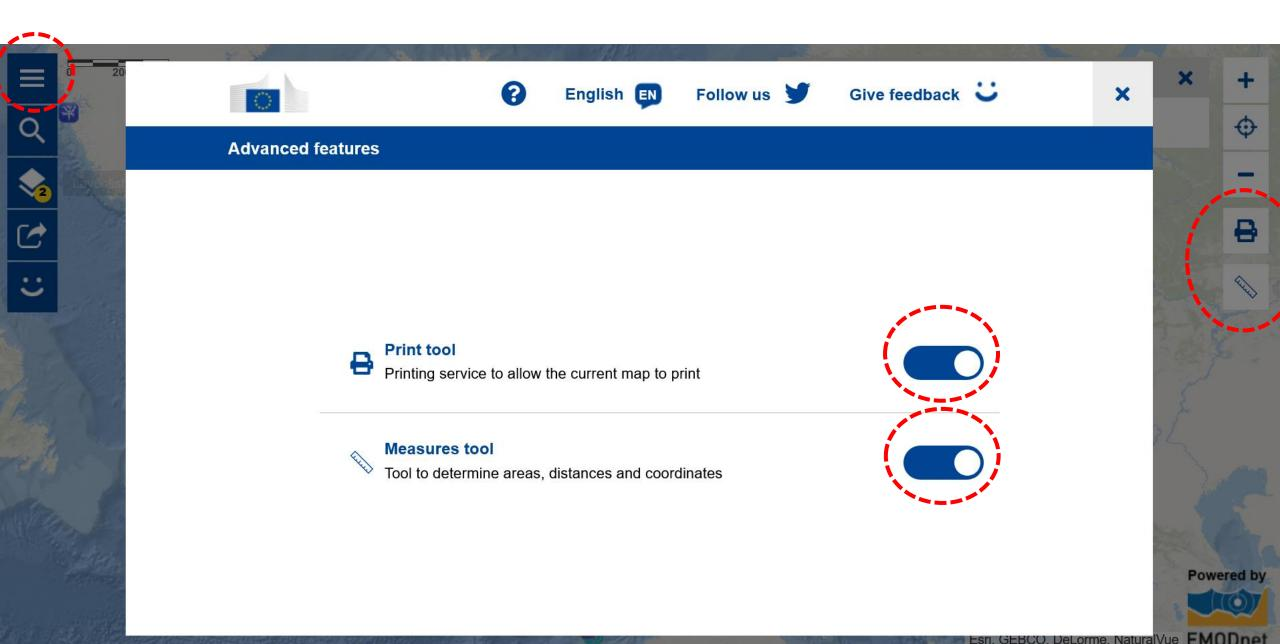




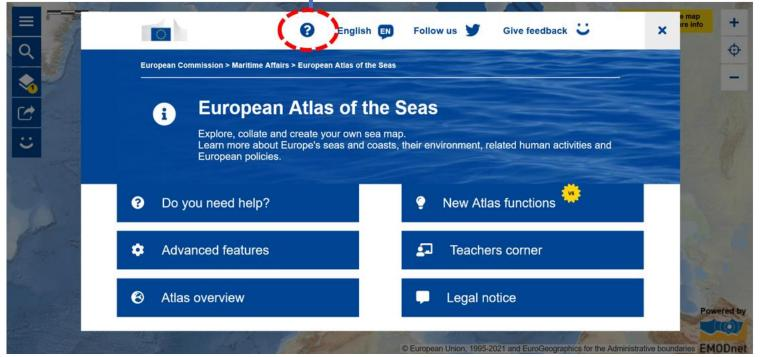
















@EuropeAtlasSeas

www.european-atlas-of-the-seas.eu

nathalie.van.isacker@emodnet.eu

