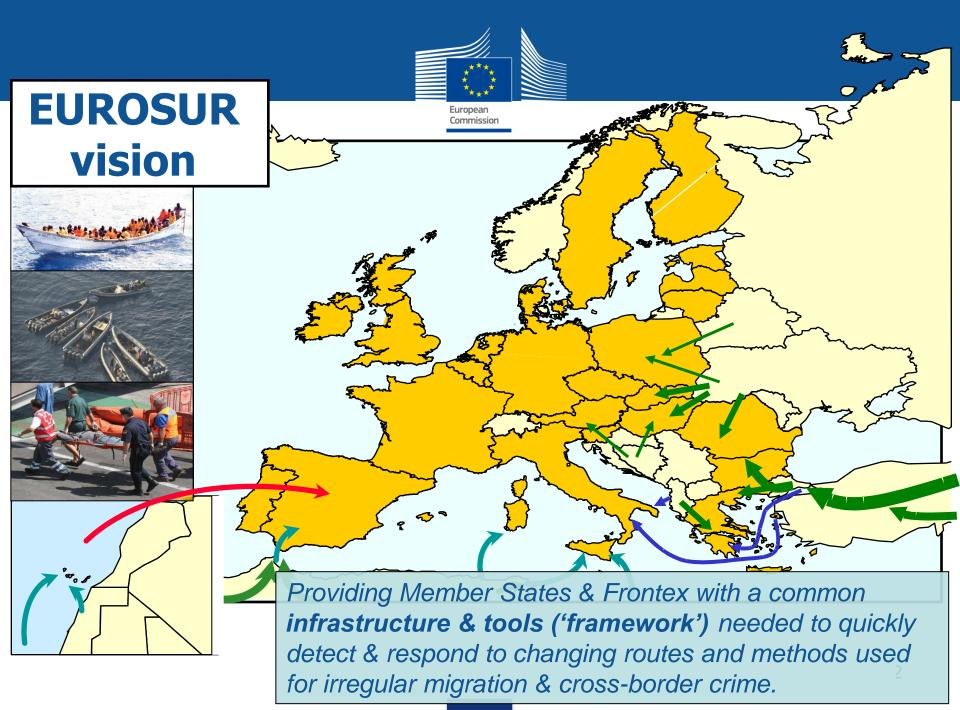
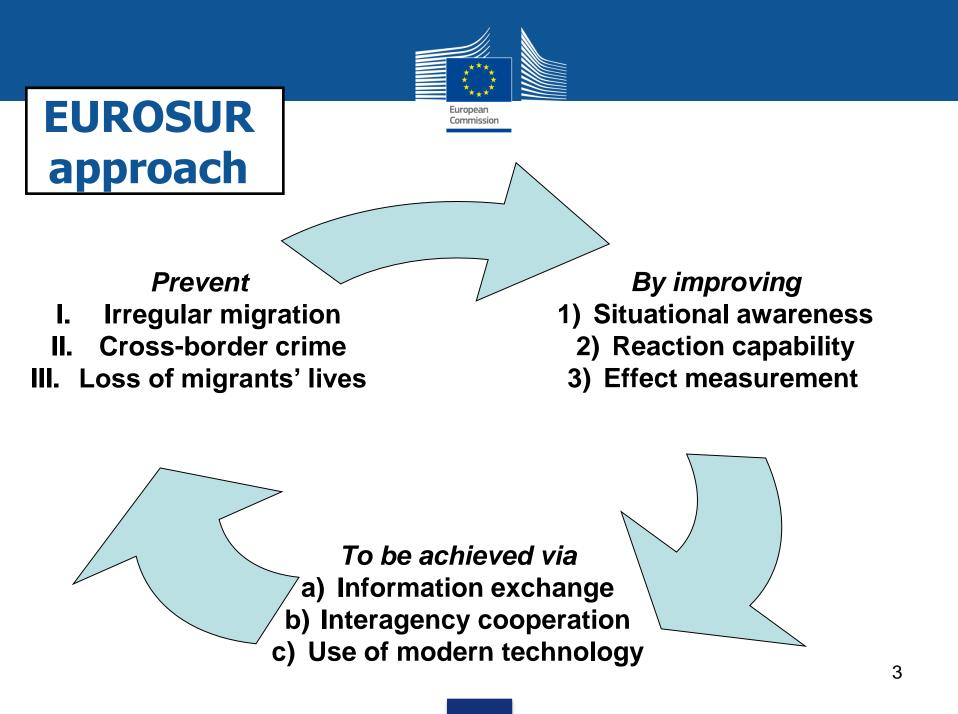


Making EUROSUR operational by 2013

Oliver Seiffarth, EC, DG Home Affairs



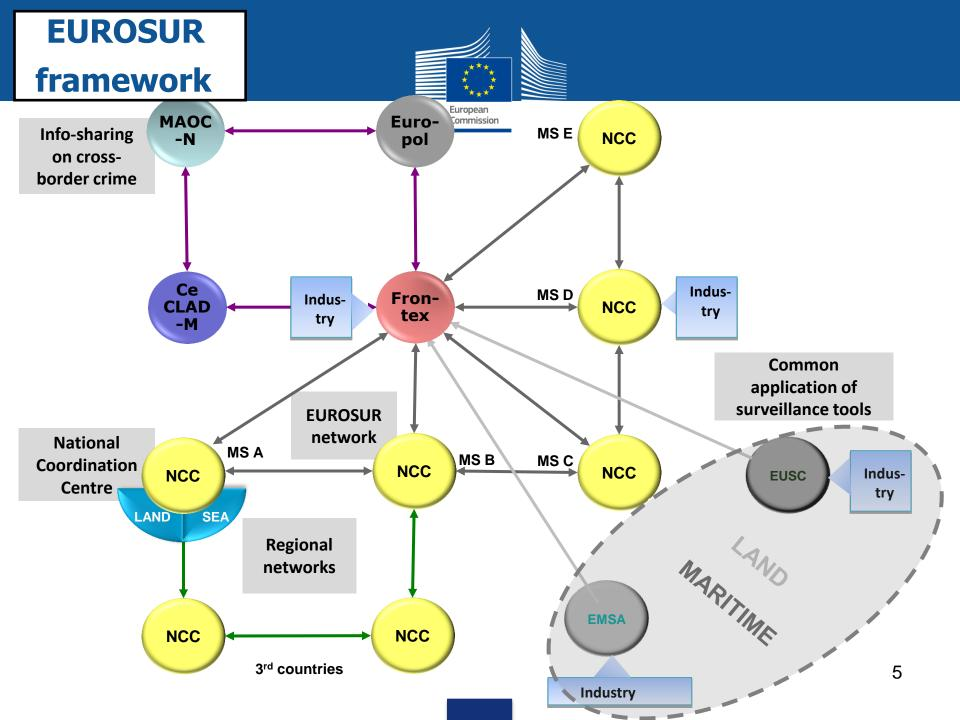




8 Steps of EUROSUR Roadmap COM(2008)68final of 13.2.2008

<u>Phase 1</u> : Streamlining & interlinking national border surveillance systems	 National coordination centres (NCCs) EUROSUR communication network Cooperation with 3rd countries
<u>Phase 2</u> : Common tools for border surveillance at EU level	4) R&D to improve performance5) Common application of surveillance tools6) Common Pre-frontier Intelligence Picture
<u>Phase 3</u> : Common Information Sharing Environment (CISE) for the EU maritime domain	7) CISE for internal security purposes8) CISE (4all)

→ EUROSUR Legislative Proposal COM(2011)873final of 12.12.2011





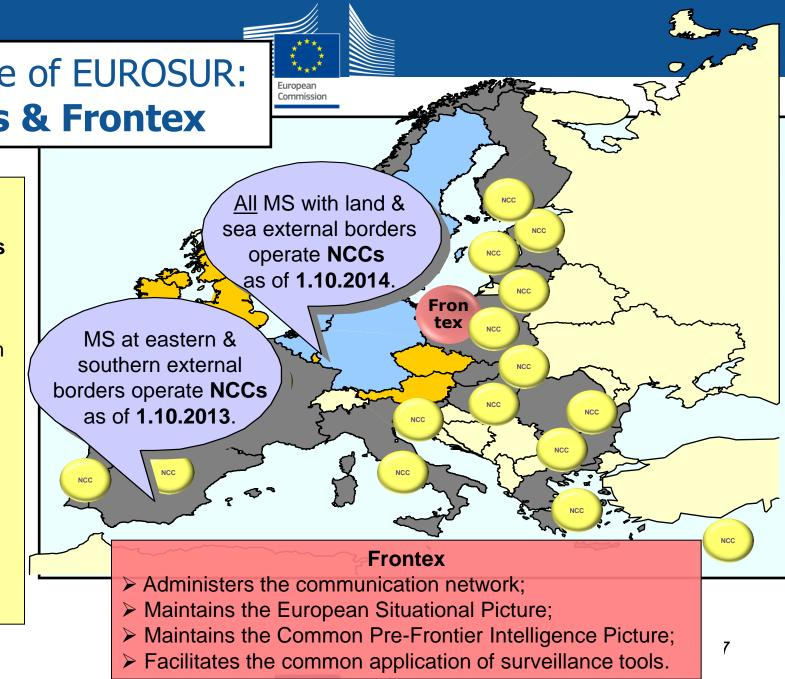


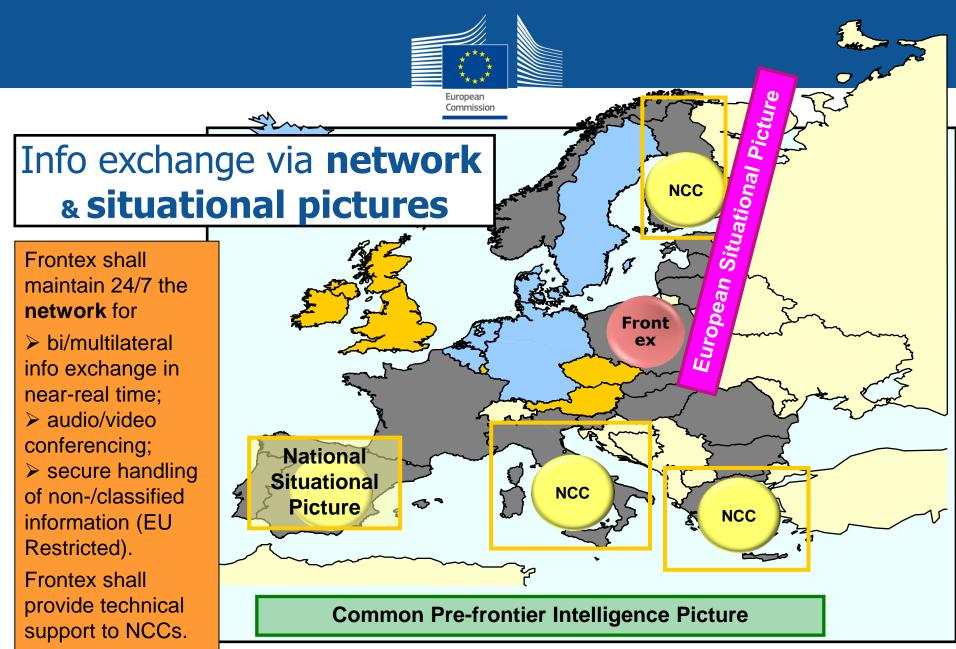
Decentralised system of systems, in which:

- NCCs form <u>communities of interest</u> & guarantee information sharing & cooperation.
- Frontex acts as a <u>service provider</u> and ensures <u>coherence</u> between main EUROSUR components.
- EUROSUR uses <u>existing</u> & provides <u>new capabilities</u> to enable Frontex and NCCs to react to changing situations in a <u>flexible & structured manner</u>.
- Border surveillance measures are risk analysis and intelligence-driven (no fences, no walls).

Backbone of EUROSUR: **NCCs & Frontex**

National coordination centres/NCCs ➢ Exchange info/coordinate betw. national authorities, with other NCCs & with Frontex: ≻Maintain National Situational Picture; > Administer national border surveillance system.



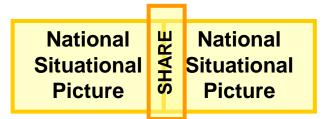


National Situational Picture

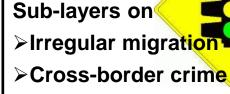


Sources:

- Nat. border surveillance system
- Sensors & patrols
- Other national centres
- Other nat. authorities & systems
- Frontex & international organisations
- Other NCCs (MS, 3rd countries)
- Regional networks with 3rd countries
- Ship reporting systems (AIS, VMS)
- Other sources








- Crisis situations
- Other events



layer

Sub-layers on

- Own assets Restricted
- ➤Areas of operation
- Environmental info



- Sub-layers:
- >Information
- ≻Analytical
- Intelligence picture
- Imagery & geodata

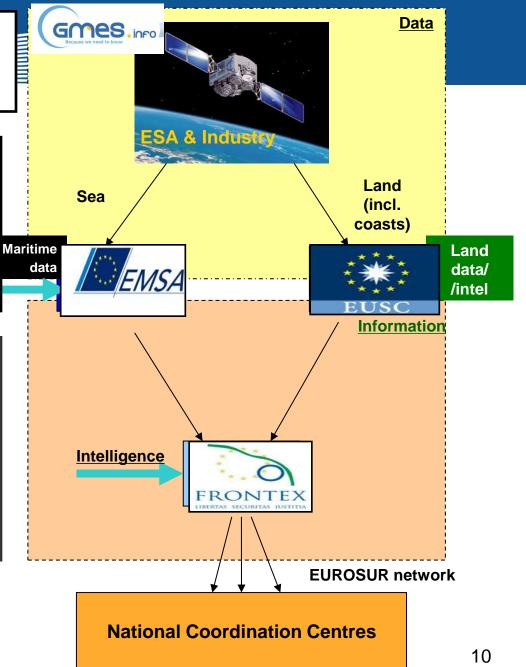
Common application of surveillance tools

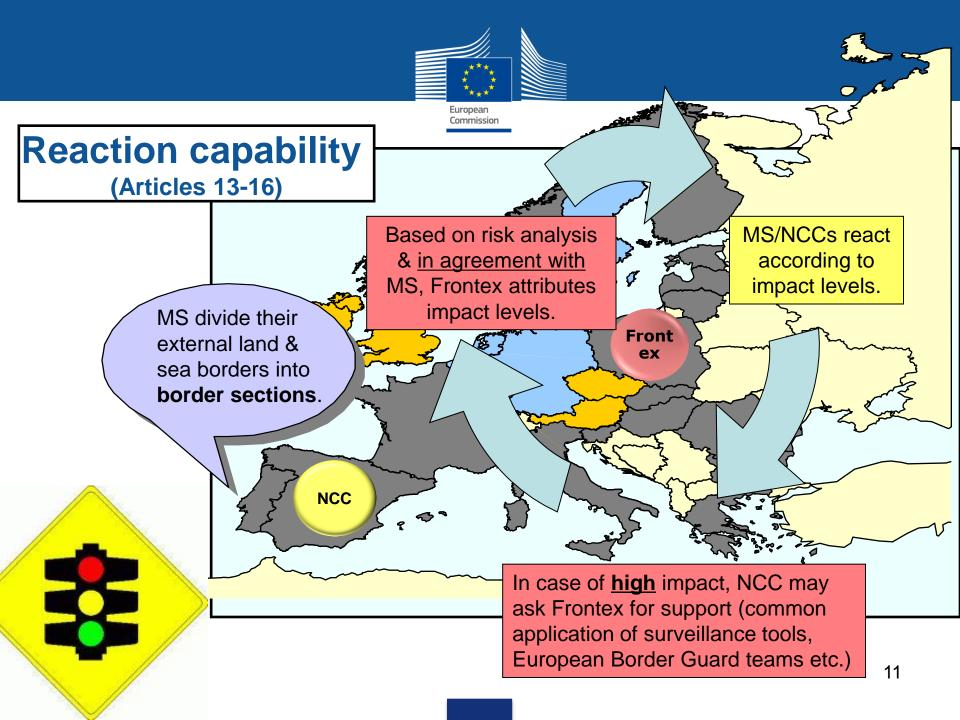
Information services

- Monitoring of 3rd country ports and coasts (embarkation points)
- Tracking of vessel
- Monitoring designated areas
- Environmental assessment

Tools

- Ship reporting systems (AIS, VMS, later on SSN)
- Satellite imagery
- Sensors mounted on any kind of platform, incl. un/manned aerial vehicles









	Component	Option x.1 Option x.2		Option x.3	Preferred options	
Step		Decentralised approach	Partly centralised approach	Centralised approach	Respon- sible	Funding
1	National coordination centres	M€ 99,6	M€ 271,6	M€ 610	Member States	EBF (ISF)
1	Frontex Situation Centre	M€ 95,6	M€ 129,8	M€ 137		
2, 7	Communication network	M€ 42,4	M€ 46,7	M€ 49,3	Frontex	Frontex (ISF)
6	Common Pre-Frontier Intelligence Picture	€ 0,0	M€ 29,3	M€ 29,2		
3	Networks with 3 rd countries	€ 0,0	M€ 5,4	M€ 25,3	Member States	DCI, EBF (ISF)
5	Common application of surveillance tools	M€ 80,5	M€ 62,1	M€ 62,3	Frontex EUSC EMSA	Frontex GMES
Total		M€ 318,1	M€ 544,9	M€ 913	Legislative finan- cial statement:	
	Preferred Option	M€ 338,7 (2011-2020)			M€ 244 (2014-20)	

Making EUROSUR operational in 2013

**** **** European Commission

EUROSUR	Development	Testing	Implementation	Legislation
Commission	2008-2011			
European Parliament				2011-2013
Member States	2008-2011		2008-2013	
Frontex		2011-13	2011-2013	
Other EU agencies	2010-2011		2012-2013	
Industry	2009-2011		2008-2013	

Perseus, Seabilla, I2C, Nereids, Simtisys, Dolphin, Sagres, Lobos etc.



Thank you for your attention. Any questions?

Oliver SEIFFARTH European Commission DG Home Affairs Unit for border management and return policy <u>Oliver.Seiffarth@ec.europa.eu</u> Tel. +32.2.299.18.92