

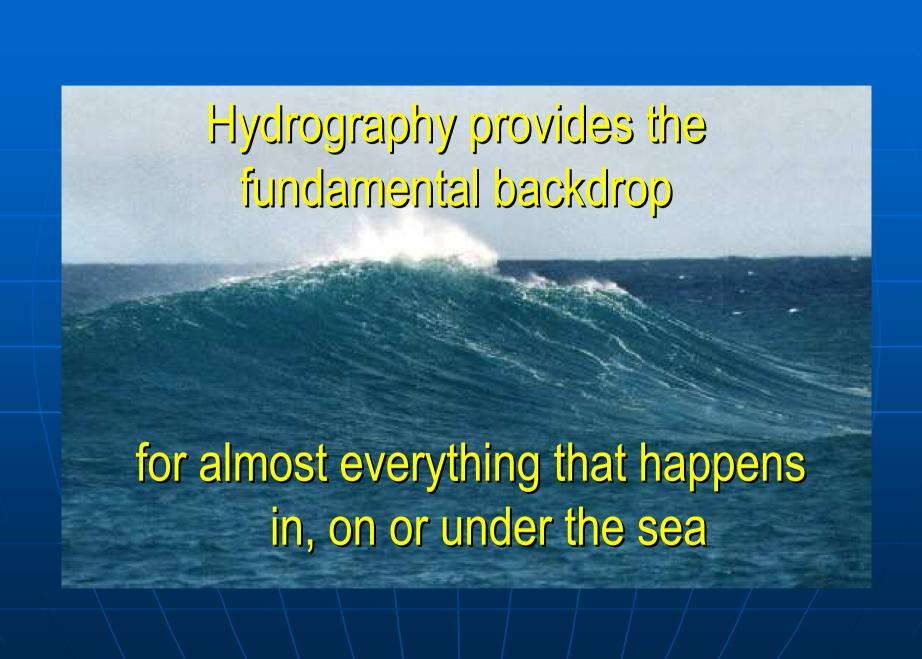
## MEETING BETWEEN IHO AND EUROPEAN COMMISSION

Brussels, 5 April 2013

Review of the MSDI work programme in relation with EC - IHO cooperation

Ellen Vos

Vice Chair MSDIWG



#### Hydrography supports:

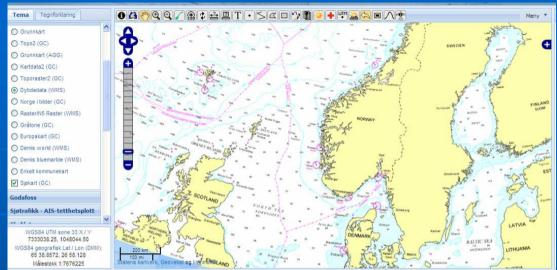
- Safety of navigation
- Protection of the marine environment
- National infrastructure development
- Coastal zone management
- Marine exploration
- Resource exploitation minerals, fishing, energy
- Maritime boundary delimitation (UNCLOS, others)
- Maritime defence and security
- Disaster prevention and response

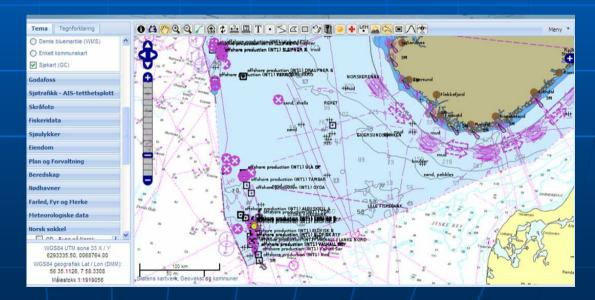
#### Hydrographic data and its role in MSDI

 Raster charts as background map

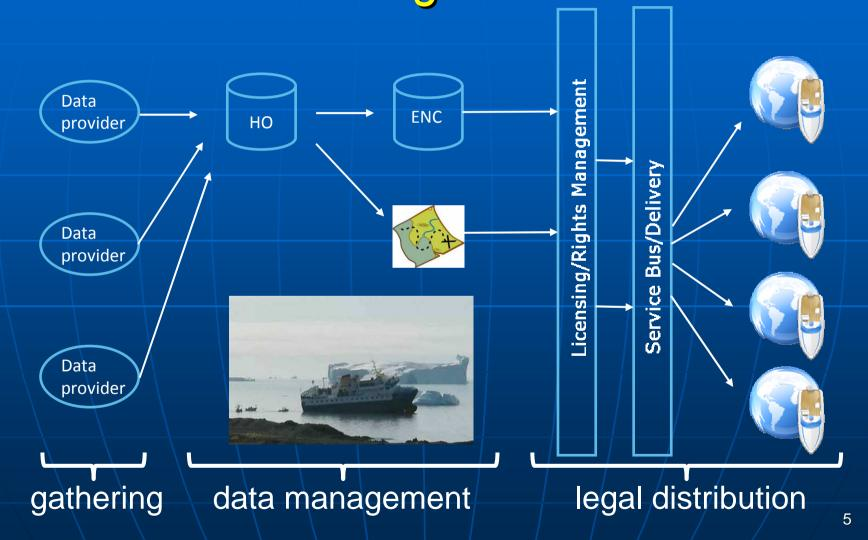
 ENC - S57 data as additional layer

• Hydrographic data sets

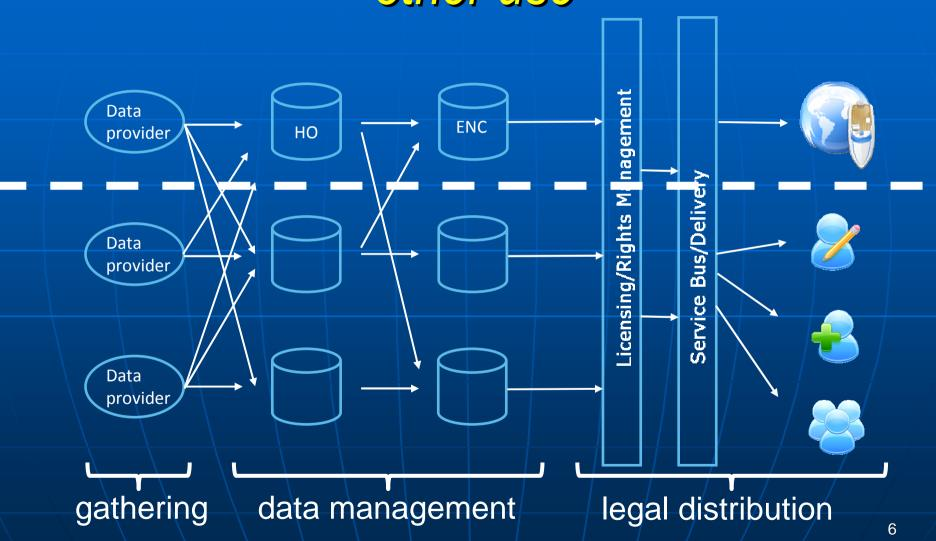




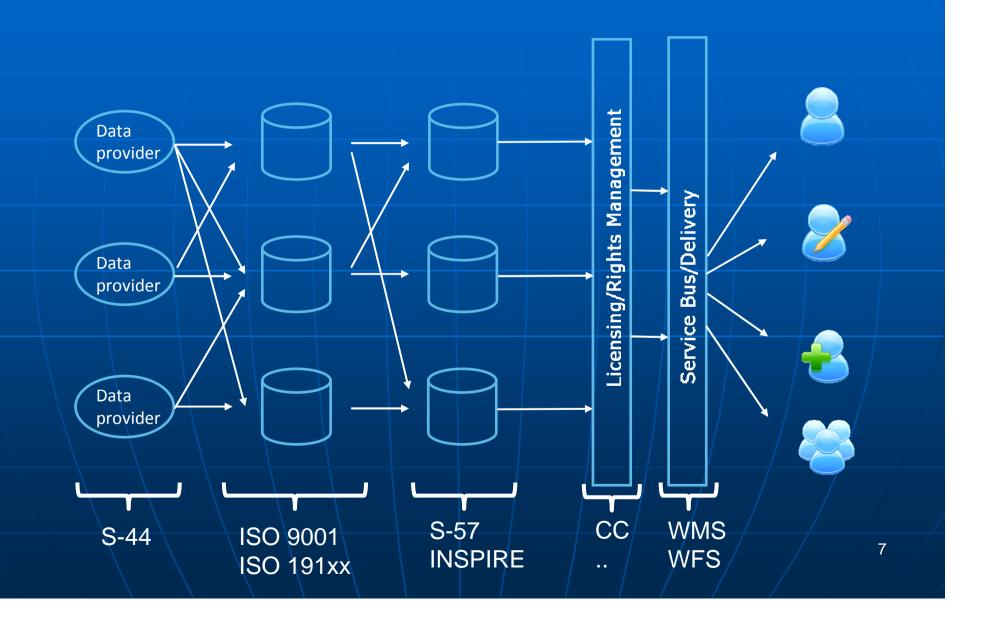
# HO traditional: Safety of Navigation



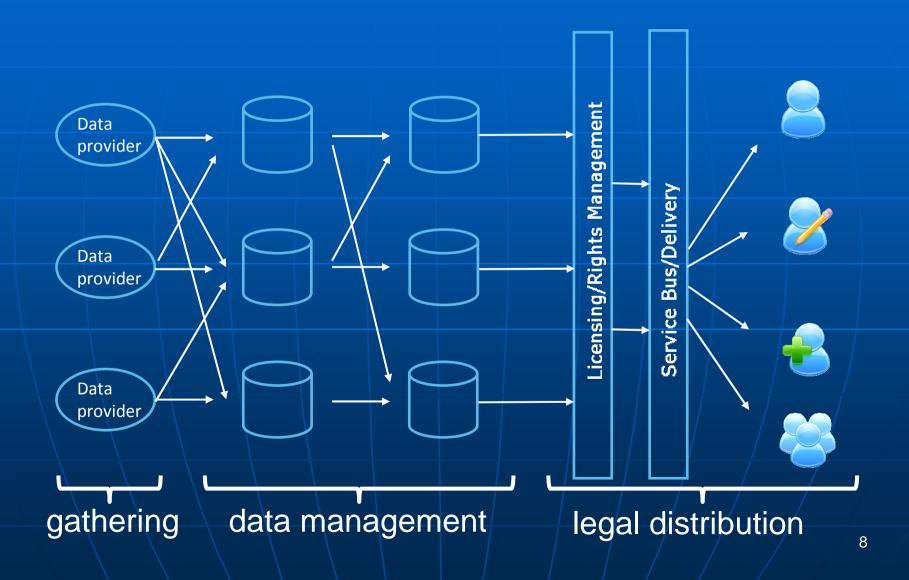
# HO today: Safety of Navigation and other use



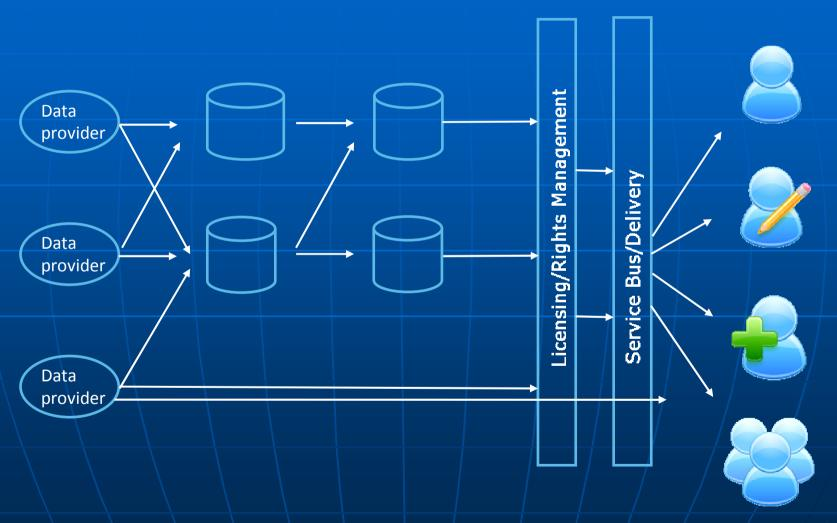
#### MSDI - Standards



### Harmonization along Value Chain



#### MSDI – the Marine Dimension



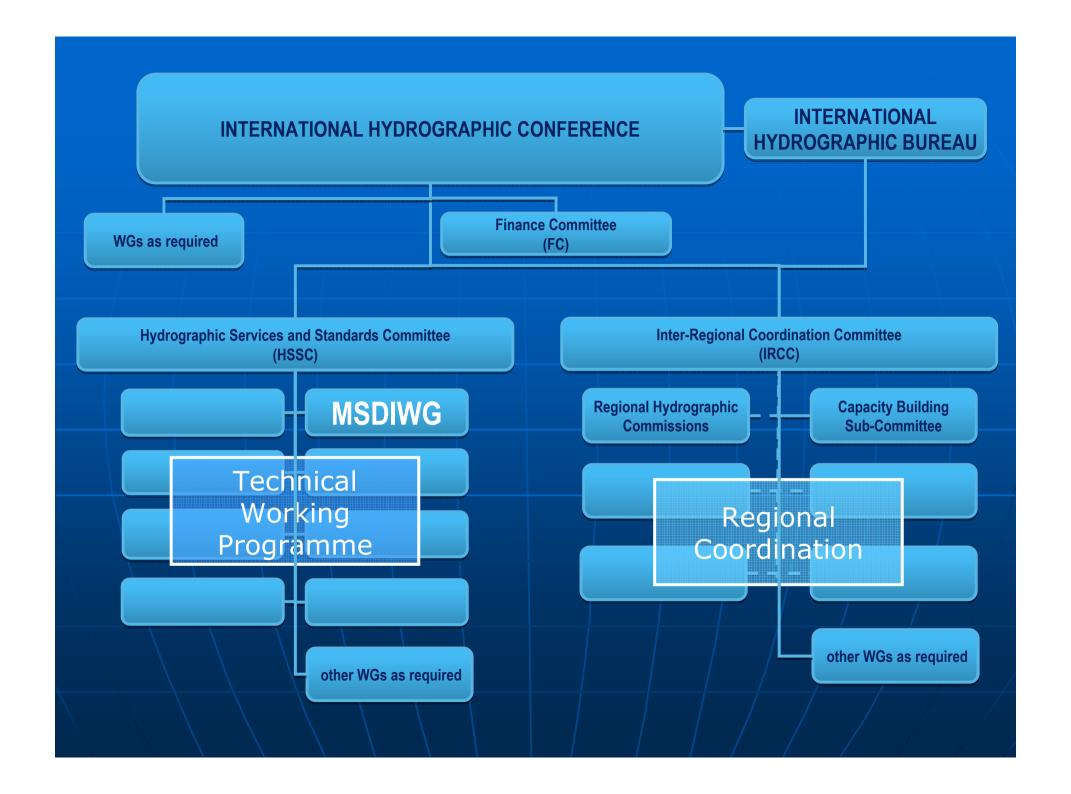
## IHO - MARINE SPATIAL DATA INFRASTRUCTURE WORKING GROUP (MSDIWG)

#### **Objectives of the IHO MSDIWG:**

Identify the Hydrographic Community inputs to National Spatial Data Infrastructures (NSDI).

- Monitor national and international SDI activities
- Promote the use of IHO standards and member state marine data in SDI activities.
- Liaise, as appropriate, with other relevant technical bodies
- Propose any Technical and/or Administrative Resolutions that may be required to reflect IHO involvement in the support of SDI.
- Identify actions and procedures that the IHO might take to contribute to the development of Spatial Data Infrastructure (SDI) and / or MSDI in support of Member States.





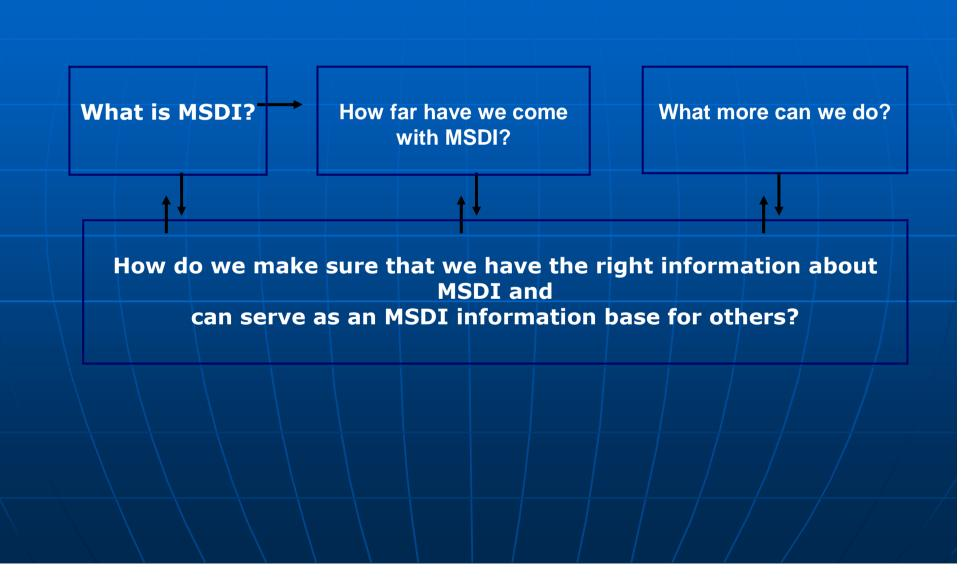
NHC	BSHC	NSHC	MBSHC	EAtHC	ARHC
		XXX			
			XXX		
XXX	XXX	XXX			XXX
	XXX				
XXX	XXX				X
		XXX	XXX	XXX	
	XXX	XXX			
			XXX		
		XXX			
			XXX		
	XXX				
	XX				
			XX		
		XXX			
	XXX				
				XXX	
			XXX		
			XXX		
			XXX	XXX	
XXX	XXX	XXX			
		XXX	XX	Х	
		XXX			X
\ \					
XXX		XXX			XXX
	XXX	XXX XXX  XXX  XXX  XXX  XXX  XXX  XXX	XXX XXX XXX XXX XXX XXX XXX XXX XXX XX	XXX  X	XXX XXX XXX XXX XXX XXX XXX XXX XXX XX

# European dimension of MSDI (in blue)

XXX: Full member XX: Associate member

X: Observer

The following work programme has been developed with a view towards a five-year horizon. It includes four proposed initiatives for the MSDIW.



#### **Initiative 1: What is MSDI? – A general approach to MSDI** Aim:

To create a general and uniform understanding of the key elements of MSDI, including concept descriptions of four subareas:

- Technical issues
- Data and harmonisation
- Governance
- Liaison with other organisations

Initiative 2: How far have we come with MSDI? – A review and status report Aim:

To review regional and national status of MSDI development

Initiative 3: What more can we do? – A strategic approach to further MSDI development Aim:

To address the opportunities and challenges for MSDI, leading to the creation of strategic plan for how the working group can support the MSDI development within the IHO and among the Member States

#### **Initiative 4: Training and communication**

Aim:

To ensure that the working group's members are adequately trained and prepared to actively move MSDI development forwards, and to position the working group as a hub of expertise concerning MSDI. Further, to ensure that MSDI stakeholders are linked to other SDI initiatives as a way to ensure that MSDI is integrated into larger scale SDI work.

