

EMODnet Partnership for China and Europe - Strengthening international ocean data through the EU's ocean diplomacy with China

MKEG 29/11/2002

Frederic Leclercq

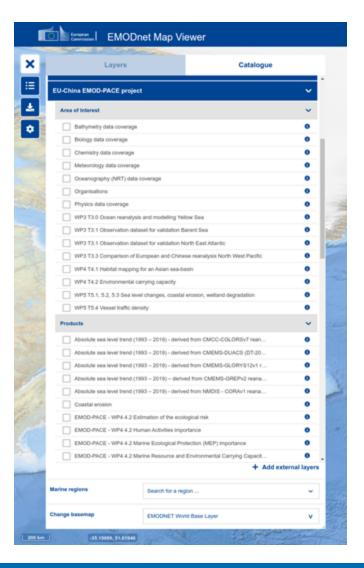






Map viewer

- Catalogue:
 - Area of interest
 - Products
 ca. 65 products (more to be added)



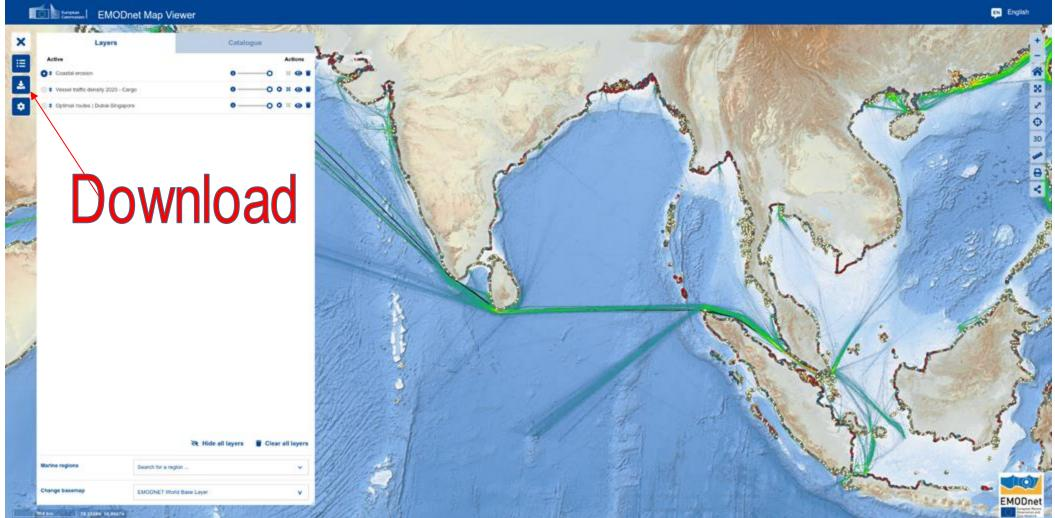


Map viewer: functionalities

- Filter layers
- Animated layers
- Bathymetry depth profile
- Share map (copy/paste link with filters)
- Change basemap
- Add external WMS layers
- 3D view
- Zoom to extent
- ...
- Subset & download (raster & vector)

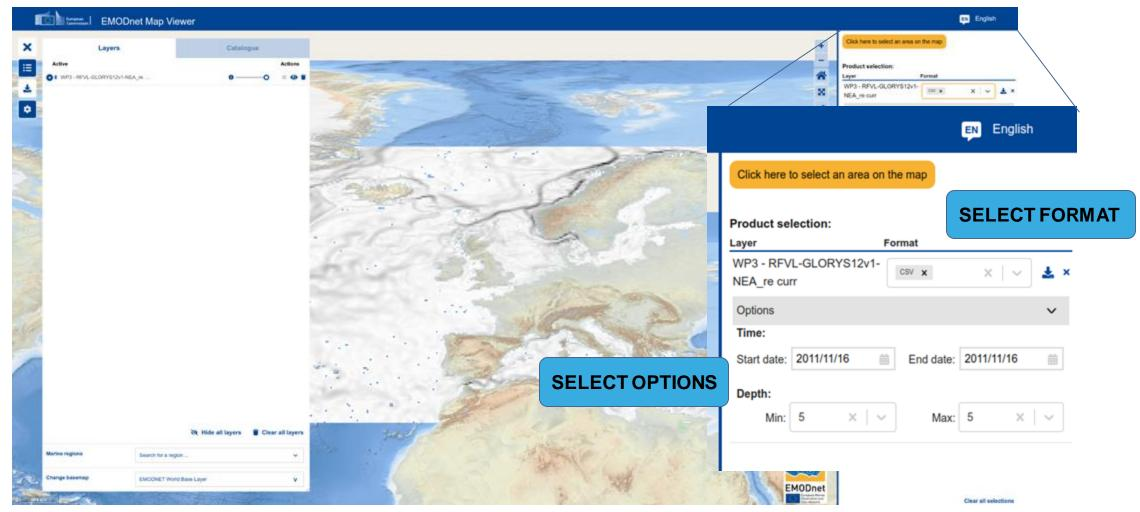


Map viewer: viewer



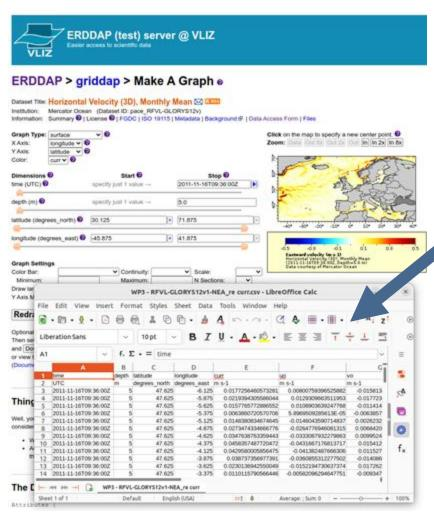


Map viewer: Download





Map viewer: result



ERDDAP

- o subset / basic wms
- Download (subset) data (e.g. CSV)

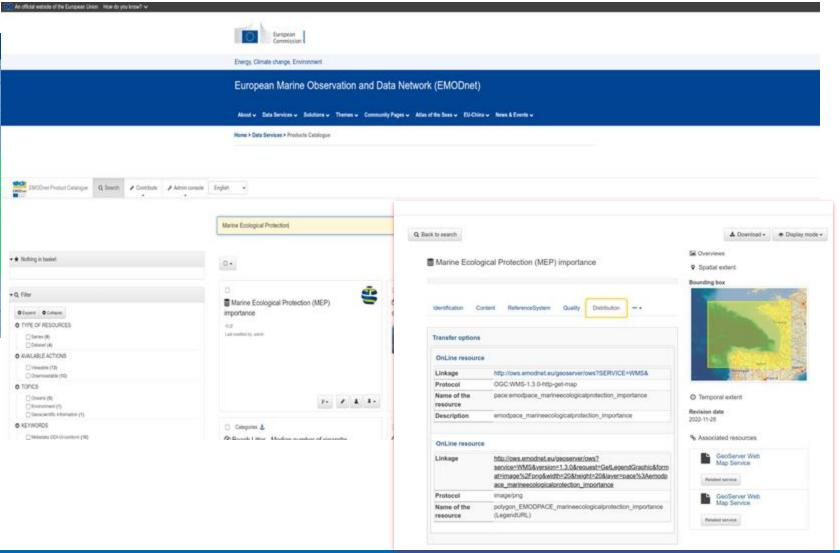
GEONETWORK link:

https://emodnet.ec.europa.eu/geonetwork/srv/eng/catalog.search#/metadata/23b00034794c50777c0c65de 05990aeda97e2ecb



Catalogue







Future vision WP1

- Continue EMODnet CP developments
 - -> PACE will automatically benefit
- Maintain and monitor the PACE system & components
 - -> assures future communication & possible meeting w/ NMDIS
- Use ODINWESTPAC & ODIS to (automatically) include (Asian) data(centers), using existing or new technologies (i.e. LOD)
- Create technology package page (i.e. OGC, ERDDAP) to encourage regional/global hubs to join EMODnet
- Create model comparison VRE/demonstrator in the EDITO Infra (EU Digital Twin Ocean)
- VLIZ joining OGC as a member

29/11/2022