

EMODnet Biology

20th Steering Committee meeting

Joana Beja, VLIZ/EMODnet Biology

29-30 April 2024 / Online



The European Marine Observation and Data Network (EMODnet) is financed by the European Union under Regulation (EU) 2021/1139 of the European Parliament and of the Council of 7 July 2021 establishing the European Maritime, Fisheries and Aquaculture Fund.

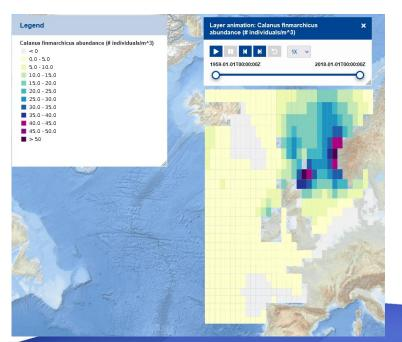
Biology

EMODnet Biology current offer

Overview of services

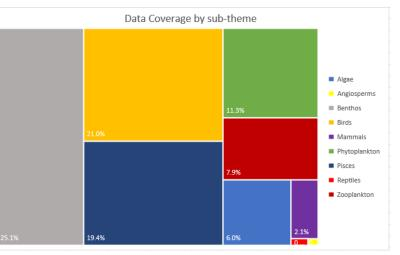
Data

- 1325 datasets published
- 40.8M occurrence records
- 96.2M measurements and facts associated with biological records
- Sub-themes: Angiosperms, (macro)Algae, Benthos, Birds, Fish, Mammals Phytoplankton, Reptiles, Zooplankton



Data Products

- 38 products
- 11 products in map Viewer (19 layers)
- 2 external products in map Viewer
- Species distribution maps (probability abundance, presence/absence, temporal changes, modelled habitat suitability, alpha diversity)





EMODnet Biology current offer

Data/Data Products for EU Policy

EMODnet

- Not easy to know which outputs (data/products) were used by RSC or for EU policy
- Results from our recent survey
 - 1 organisation declared they had used our data for their work
 - 3 organisations declared they had submitted data to EMODnet Biology (they are part of the consortium)
 - 3 organisations declared they had used data products (R Packages, distribution maps)
- Not easy to obtain information to publish use cases that demonstrate the use of our outputs in EU policy/RSC
- Published 4 leaflets with information costumised to each RSC
 - <u>https://emodnet.ec.europa.eu/en/biology#Communication</u>



EMODnet Biology Future look

Service evolution

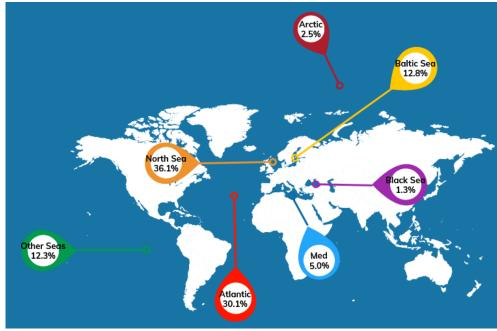
Workplan 2023-05-10 to 2025-05-09

- Data infrastructure developments
- Data Publication
- Data Product creation/Publication
- Increase communication and collaboration with RSC and other stakeholders
- D4.2.4 Report on progress for the publication of fisheries survey data due 2024-05-09

Key gaps

- Data collected under Directive framework (MSFD, Birds and Habitats)
- Arctic Ocean, Black Sea, Mediterranean Sea
- Angiosperms, Mammals, Reptiles
- Expertise in birds/mammal migration patterns





Engagement, Partnerships and Use Cases



- Ongoing discussions with JRC regarding biodiversity monitoring efforts and data availability via EMODnet Biology
- Last Use case: <u>"Facts and figures on the importance of UNESCO World Heritage Marine Sites for marine biodiversity"</u>
- IFREMER re-joined consortium as data provider
- Collaboration with EMODnet Seabed Habitats for product creation: benthic species lists for each individual habitat polygon as well as summaries of species for different habitat types
- Ongoing discussions for future collaboration with EMODnet Geology for joint product creation



Events attended Since last SC meeting



November	December	January	February	March	April
 EuropaBON Webinar: Stakeholder consultation (online) EuropaBON workshop (online) EMODnet Jamboree and Open Conference (Brussels, Belgium) 	. EMODnet Steering Committee meeting (Brussels, Belgium) . MSFD Expert Network on Marine Biodiversity meeting (Incidental Bycatch Threshold Values) (online)	. EMODnet future evolution and governance (Online)	. EMODnet webinar for EU Mission: restore our Ocean and Waters and Horizon Europe (online) . Meeting with Eurostat (online)	 . VLIZ Marine Science Day (Oostende, Belgium) . EMODnet TWG meeting (online) . Iliad Webinar: Digital Twins of the Ocean and Biodiversity (online) . NECCTON workshop on standardization of biodiversity products 	. EMODnet Biology annual meeting (Constanta, Romania) . EMODnet Biology workshop for the RSC (hybrid) . EMODnet Vision 2035 Drafting Group (Online)



Questions for further discussion



- Data policy statement for EMODnet data/data products should be easily available in the CP
- Clarification needed on the inclusion of EMODnet Biology products/data in the data lake and catalogue
 - Concerns about provenance degradation
 - Will we have access to usage metrics for our resources in the data lake/catalogue?
 - Data product reformatting done without output confirmation by consortium partners. Are the products altered in any way (e.g. do values change)?
- EU funded projects outputs submitted to EMODnet
 - Expectation management. What constitutes submission of data/products to EMODnet?
 - Is a metadata record in the EMODnet catalogue sufficient?
 - Do the data/products need to be available in the map Viewer/webservices?
 - The work/support required to publish data/products is not negligible
 - This task was not envisaged in our workplan-> no resource (human/financial) available
 - EMODnet Ingestion webinar is a first step, but insufficient as it (naturally) does not provide detail specific for each lot
 - EMODnet Biology has a workshop planned for the EU projects and might adjust this to include a data training aspect
 - Collaboration with Seabed Habitats when it comes to data submission from these projects
 - What support does DG MARE and CINEA have in place for the thematic lots?





EMODnet



emodnet.ec.europa.eu

Stay up-to-date with the latest news

in X 🖸



Unless otherwise noted the reuse of this presentation is authorised under the <u>CC BY 4.0</u> license. For any use or reproduction of elements that are not owned by the EU, permission may need to be sought directly from the respective right holders. The European Marine Observation and Data Network (EMODnet) is financed by the European Union under Regulation (EU) 2021/1139 of the European Parliament and of the Council of 7 July 2021 establishing the European Maritime, Fisheries and Aquaculture Fund.