

# **EMODnet Physics**

#### 18<sup>th</sup> EMODnet Steering Committee

Antonio Novellino

EMODnet Physics www.emodnet-physics.eu

The European Marine Observation and Data Network (EMODnet) is financed by the European Union under Regulation (EU) 2021/1139 of the European Parliament and of the Council of 7 July 2021 establishing the European Maritime, Fisheries and Aquaculture Fund and its predecessor, Regulation (EU) No. 508/2014 of the European Parliament and of the Council of 15 May 2014 on the European Maritime and Fisheries Fund.

Status update (EMODnet Physics)

- Deliverables (status quo)
  - WP1 Delivered 32/33 of planned, overall 39
    - annual assembly postponed to next quarter
  - WP2 Delivered 30/32 of planned, overall 38
    - TSM (v.2 integrated high resolution in major rivers mouth, CNR ISMAR has yet to complete the processing)
    - Wave regional sort term forecasts suspended to avoid misunderstanding on the EMODnet Physics scope (i.e. on data not on forecasts) we will work on different in situ short term prediction (after summer)
  - WP3 Delivered 11/11 of planned, overall 16



## Status update (EMODnet Physics)

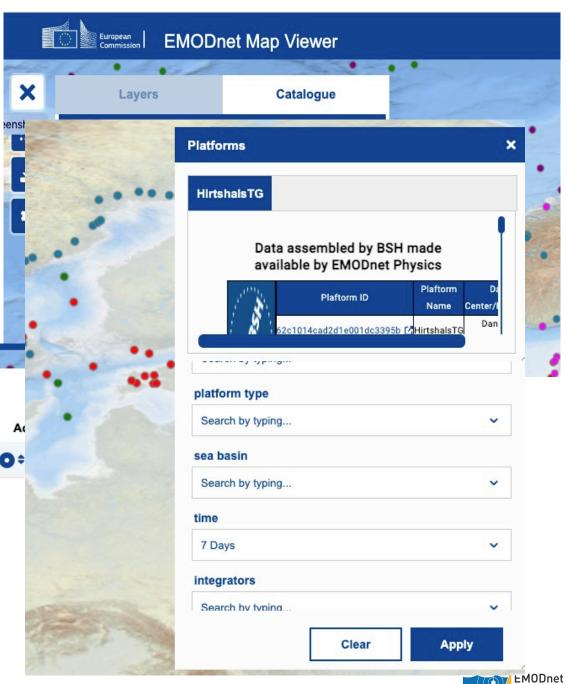
#### • Centralization:

emodnet-physics.eu	prod-xxx.emodnet-physics.eu	emodnet.eu
data:	data:	data:
<ul> <li>as is</li> <li>nrt collections</li> <li>dm collections</li> </ul>	<ul> <li>River, Sea Level</li> <li>Sea Level</li> </ul>	• X • X
<ul> <li>products:</li> <li>nrt products</li> </ul>	products:	products:
<ul> <li>dm products</li> <li>trends</li> <li>maps</li> </ul>	<ul> <li>dm products</li> <li>trends</li> <li>maps</li> </ul>	<ul> <li>dm products</li> <li>trends</li> <li>maps</li> </ul>
web prod page		

- update the "temporary" workflow
- link (from static) the web prod pages
- data "as is"  $\rightarrow$  realtime.emodnet-ingestion.eu  $\rightarrow$  CP

#### Status update (user feedback)

- positive to have all the themes together (very welcomed)
- need improvements (missing of some features)
- problems CP UX → (how to... manual/video...)
- not easy to give feedback
- need to improve the portal features and get close
   to «old» standard
- users get lost in "Layers" and "Catalogue"
- filters/legend a bit hidden
  - (and users do not get they need to activate it)
- in situ plots/data popup on top of the filters (and not optimal sizing)



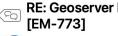
×

冟

### Status update (EMODnet Physics $\rightarrow$ CP) JIRA on Physics

project = EM AND assignee = "helpdesk@emodnet-physics.eu" AND status != Done ORDER BY description ASC

0	rder by Description	~	1	
	EM-538 Layer EP_HFR_CFM_EUROPE not working in Physics WMS			
<b>%</b>	EM-596 EMODnet Physics Catalogue Service to Harvest			
Ð	EM-210 GetLegendGraphic not supported for High Frequency Radar W	MS		
9	EM-530 Physics - EMODnet Catalogue Tags			
۹.	EM-87 Physics - Web Services MetadataUrl and DataUrl fields			
	EM-786 Downloads via layer description button dumps raw data in brow	vse		



RE: Geoserver Remote Code Execution - CVE-2022-24816

Bart Vanhoorne <bart.vanhoorne@vliz.be

ear technical coordinators

#### All Geoservers have been updated, amazing want to thank everyone for the speedy action on this

lot	URL	version	updated	fix
Central Portal	https://ows.emodnet.eu/geoserver/	2.23.0	0	2023-04-18
Bathymetry	https://ows.emodnet-bathymetry.eu	2.22.2	0	2023-04-28
Biology	https://geo.vliz.be/geoserver	2.23.0	0	2023-04-18
Chemistry	https://geo-service.maris.nl/emodnet_chemistry	2.22.2	0	2023-04-28
Geology	https://drive.emodnet-geology.eu/geoserver	2.22.2	0	2023-05-01
Human Activities	https://ows.emodnet-humanactivities.eu/geoserver	2.22.2	0	2023-05-05
Physics	https://prod-geoserver.emodnet-physics.eu/geoserver/web/	2.22.2	0	2023-05-04
Seabed Habitats	https://ows.emodnet-seabedhabitats.eu/geoserver/	2.23.0	0	2023-05-16

6 open tickets (4 almost obsolete)

a "title convention" would help:

Prj – what - service – problem – descr

Physics – RfF - Geoserver WMS – EP\_HFR\_CFM\_EUROPE – not working

need to expand the JIRA terms: RfF, RfC, RfE ...

- issue identified
- jira to notify
- (mail to check that ticket was received)
- team fixed
- jira closed

worked well because clear fix with clear procedure,

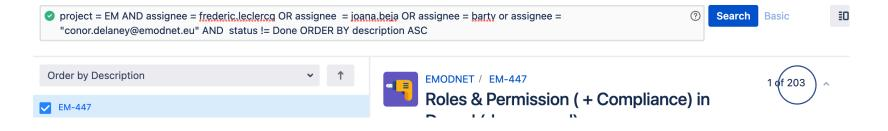
18th EMODnet SC 23 May 2023

RfF – All – Geoserver – Remote code [...]



### Status update (EMODnet Physics $\rightarrow$ CP) JIRA on CP

project = EM AND assignee = frederic.leclercq OR assignee = joana.beja OR assignee = bartv or assignee = "conor.delaney@emodnet.eu" AND status != Done ORDER BY description ASC



project = EM AND assignee = frederic.leclercq OR assignee = joana.beja OR assignee = bartv or assignee = "conor.delaney@emodnet.eu" AND creator = "helpdesk@emodnet-physics.eu" AND status != Done ORDER BY description ASC

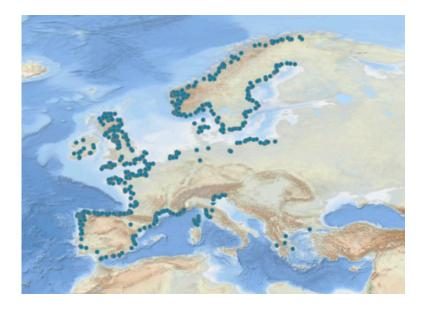


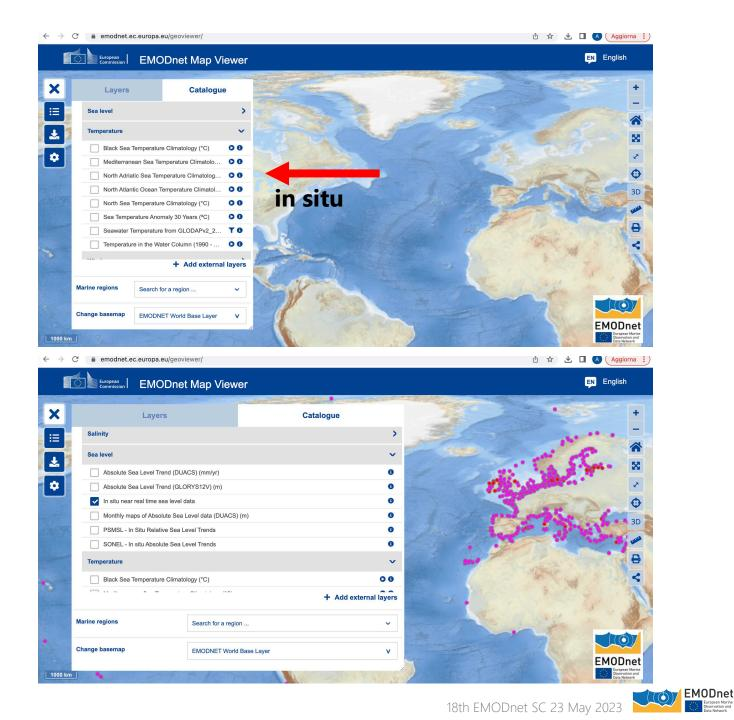
- not "personal" assignee would be appreciated e.g. hd or one per service type
- difficult to find requests from thematic lots



### Status update (Products)

- Products update planning
  - Update:
    - T/S (CORA)  $\rightarrow$  up to 2022
    - Impulsive Noise Event Register
    - TSM
      - low res for pre-view
      - metadata → full res download
  - Dismiss (from CP-geoviewer):
    - Regional T/S products





• new approach to show and update products



### Status update (Monitoring indicators)

- 1A Volume and coverage of available data
  - We report on number of plaforms per theme
  - Volume (in GB of data) difficult to catch (the more the sources adopt recommendations (e.g. ERDDAP) the less the volume we buffer/cache
  - Useful to have the Sea Basin Shape from the CP
  - Useful to have a platform counter on the Central Portal
  - $\rightarrow$  move to data-days per platform-theme (\*)
- 1B Usage of data
  - before Centralization we were collecting the usage in terms of views (platform pages)
  - now we can only track the number requests (transferred volume) when mediated by our back-end services
  - difficult to comment on the scope of the use
- 2A Volume and coverage of available data products
  - would make more sense a Y/N tick on Global/Regional Sea gridded prods are likely to be 100% of their scope
- 2B Usage
  - same as 1B

(\*) discontinuity with current system



### Cross-Thematic Interactions (since last SC+TWG)

- Chemistry Ingestion
  - River Products
  - Citizen Science oriented actions (EMD2022, METROSEA2022, ...)
- PACE in situ Sea Level prods update (WP5)

### **External interactions**

#### New networks:

• EMANEDS/TRANSEurope MARINAS, AIVP international assotiation of ports and cities, ONTM (NGO) Marine Protection Observatory,

#### EU level:

- TG NOISE (+ ICES member, and CTN permanent attender),
- CMEMS INS TAC: set up of TWG on common workflows and prods
- EuroGOOS: TWG, DATAMEQ WG, Task Teams (ferrybox, HFR, gliders, tide gauge), ROOSs
- H2020 Projects: ARICE, EuroSEA, JERICO S3 and DS, SO-CHIC, NAUTILOS, BlueCloud, ENVRI.FAIR, ...

#### **Global level:**

 SOOS, SAON, NOAA (ERDDAP), WMO WGs (WIS, WISC), IOC (Ocean Decade, GOOS, OceanOPS, IODE), AniBOS, OceanGliders, Educational Passages, ICES



#### **Future Outlook**

- Follow up on:
  - Voluntary Opportunity Sailing Ship
  - Fishing Vessels Observatory Network
  - Low Cost Tech
  - H2020/HE/MISSION projects
    - (ARICE, SOCHIC, NAUTILOS, OCEANICE, BlueCloud2026, OLAMUR ...)
  - SOOS, CoastPredict, AtlantOS, GOOS OCG, and many others













MINI - SOLO



#### **Events Outlook**

- Meetings/Events (since September 2022) •
  - Participated to 39 events
  - up coming (co-organizer):
    - Ocean data hours, the Ocean Race Village, Genova Pavilion, Aarhus (5/6/2023)
    - Ocean data hours, the Ocean Race Village, Genova Pavilion, The Hague (12/6/2023)

CENOVA SUPPORTE

Tuesday, 27 June 2023 10.30 - 13.00

14.30 - 17.00

and Climate Change

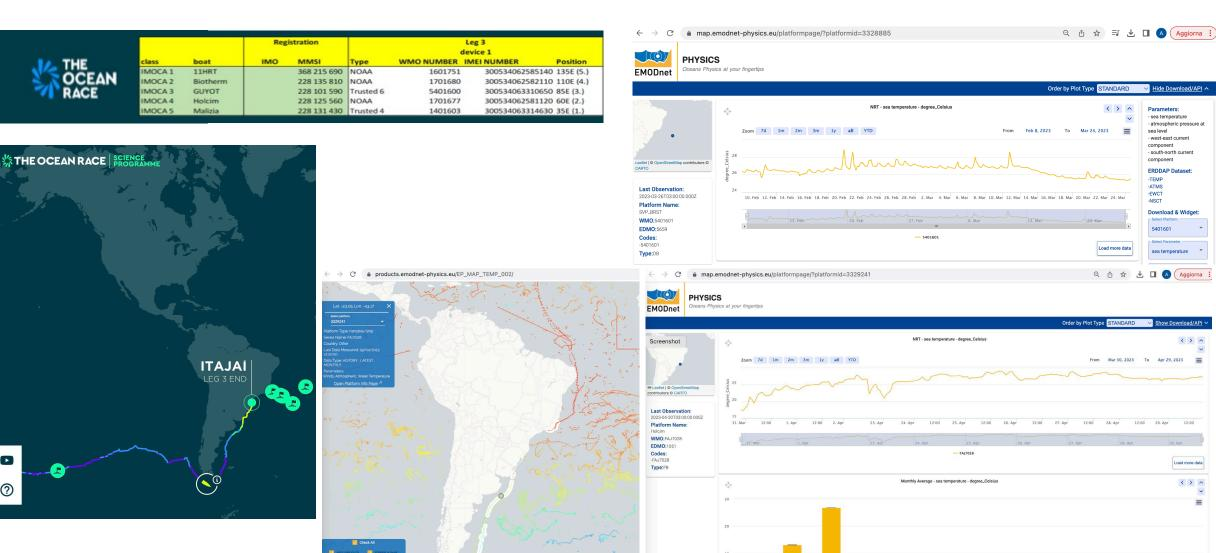
Wednesday, 28 June 2023

10.30 - 13.00 / 14.30 - 17.00

- Ocean data week, the Ocean Race Village, Genova (27-30/6/2023)
- SOOS Symposium, Hobart (14-18/08/2023).
- Summer schools (Gliders, AUV, CS ...)
- ...
- Low cost Tech Side event at EuroGOOS conf. (Oct 2023)
- Low cost Tech Side Event Oceanology London (Mar 2024)
- Ocean Sciences Meeting New Orleans (Feb 2024)
- ٠ ...







working on a OR-EMODnet use case



e mean

✓ Hide Download/API ∧

Parameters:

sea level

component ERDDAP Dataset -TEMP -ATMS

-EWCT

-NSCT

5401601

20 404

- sea temperature - atmospheric pressure at

- west-east current component - south-north current

Download & Widget:

sea temperature


< > ^

Load more data

< > ^

Load more data

=



#### emodnet.ec.europa.eu

Your gateway to marine data in Europe