Data needs to support Maritime Spatial Planning at sea-basin scale

Jens Perus

Centres for Economic Development, Transport and the Environment in southern Ostrobothnia

Finland

SeaGIS-project leader (http://seagis.org)

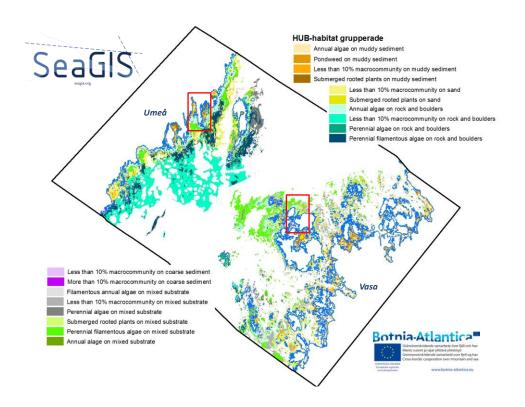
22nd MODEG-Meeting 2 October 2014, Brussels


Data needs

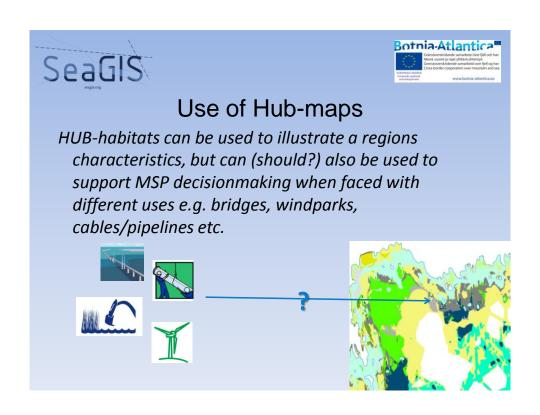
- Depth
- Geology
- Currents
- (Exposure)

important for models

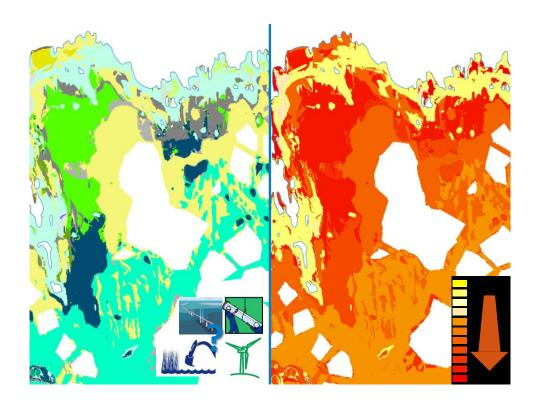
HUB classification Hierarcical classification with 6 -levels: 1) Region (Baltic) 2) Vertical zones (photic/aphotic) 3)Substrate (rock/sand/mud...etc.) 4) Community structure (epibenthic/infaunal) 5)Characteristic community (sp. group) 6) Dominating taxa (species)







	Activity catagury	0 = ingen pöverkan // ei vaikutusta 1 = iken pöverkan // vähäinen vaikutus 2 = (tydilig) pöverkan // (sehriy) vaikutus 3 = betydande pöverkan // merkittövä vaikutus Huma ettirity, prayy ur a iliset ta auture of the prayz	4A.A1C Baltic pha	AA.A1C1 Balti	AA.A102 Balti	AA.A1C5 Balti	AA.A1D Baltic	4A.A1E Baltic phat	AA.A1E1 Balei	aa.a16Baltiophal aa.a161Balti	an.atH Balticphat	AA.A1H1Balti	AA.AllBalticphati	AA.A1J Balkic	AA.A1B Baltic	AA.A15 Baltic	AA.AZW Beltie	AA.A2T Baltic	AA.A4U Baltic	AA.BIV Baltic	AA.B4U Baltic	AA.F Baltic ph	AA.Hin Balticpha	AA.HIAIBaltu AA.4162 Balsi	AA.H1B Balticphat	AA.H181 Belti	AA.H1B2 Balti	AA.H1B4 Belti
	5 73437	characterite de	perennial alque				equatic marr	spikenthic bive		spibsathic cai	spikenthic mar		spikenthic cru		anft cruture .	annual algar	micraphytaben	sparre opileat	BE BRECKECHEN	mixed spikenth	Application of the last of the		smordent reds		out married res			
	912027	deminated by		Fueurspp.	perennial nantitame perennial fallare rec	perennial filamenta			Mytilidae	hydroide(Hydroxos		crusture mare anime	Annual of Balanita											common road (Phra		panduood (Patama-	Zannichelliazpp. an-	Charalor
1		Windforms, bridges, pil platforms (construction phase) Offshore constructions, bridges etc.	2	1		2				2 2				2 2		1 2		2				2			2	2	2 2	2
1		Ottzhare canztructions, bridger etc. Cabler and tranzmizzion liner										Н										H			ť	1	1 1	H
1		Pipeliner	1		1 1					1				1		1 1			•			П			12		1 1	12
4		Cabler and pipeliner (construction phase)	2	2	2 2	2	2	2	2	2 2	2	2	2 2	2 2	2	2 2	2 2	2	2	2	2 1	2	2	2 7	2	2	2 7	2
4		Coartal wartowater treatment plants with outlets to these a	2	2	2 2	2	1			1 1			1 1			2 2	2 2	1		2	2 1	2	2	2 3	2	2	2 2	2
	Recreation	Diving	1	1	1 1	1	1		1	1 1	1	1	1 1			1 1	1 1		•			1	•	•	1	1	1 1	1
1		Public beacher, bathing riter and beach replenishment	2	2	2 2	2	2	2	2	2 2	2	2	2 2	2		2 2				1	1 1	2	2	4	: 2	2	2 3	2 2 2 1 1 2 2 2 1 2 2 2 1 1 2 2 2 1 1 1
9		Taurist resents and watersport contros Summer houses	÷	1	44	1	14	-	4	2 2	2	2	1 1	2		2 1	2 2	2	1	4		44	4	41	14	1	41	Ηć
1		Summer hower Recr. basting: mater-driven		1					4	+				+		1 1	ж.	1	4	+		н	4	41	12	1	44	2 2 2 1 1 1 2 2 2 1 1 2 2 2 1 1 1 0 0 1 1 0 1 0
1		Roor, beating: meter-arivon Roor, beating: wind- and murcle-drivon											1 1	1		1						ь		41		-	-	+
1		Rocr. furbing: polagic			•											•						н					•	2 2 2 2 1 1 0 0
1		Rocr. firhing: no arrhano, zhallau wator, battam	Ť		1 1							Ť										i		1	H.	Ť	113	+
1		Hunting of birds and seals		•																					Ħ÷.		• 6	ΗŤ
d		Wildlife watching		•																		10				•	• 6	1
d.	Other war	Aquacultura	2		2 2		2			2 2						2 2					2 2		2	2 7	2	2	2 7	2
1		Coartal agriculture and forestry	2	2 :	2 2					2 2			2 :	2 2		2 2			1	1	1 1	2	2	2 ;	2	2	2 7	2
8		Callocting and harverting of living resources	1	1	1 1	1	1	2	2	1 1	1	T	1 1	1 1	1	1 1	1 1	1	۰	1			1	1 11	1 2	1	111	1 2
4		Military aperations	1	1	1 1	1	1	1	1	1 1	1	1	1 1	1	1	1 1	1 1	1	1	1	1 1	1	1	111	1	1	1 1	1
9		Nature and cultural conservation	2		2 2					2 2	2		2 2			2 2		2			2 2		2	2 7	2	2	2 7	2
1		Rezearch	1		1 1	1	1	1		1 1	1	1	1 1	1 1		1 1		1				1		1 1	1	1	1 1	1
12		Shipping(coartel)	2		2 2	2	1	2		1 1		1	2 2	1		2 2		1				1		4	- 2	2	2 2	12
1		Shipping (affzhare)	2	2 :	2 2	2	1	2	2	111	1	1		44	1	1 1	1 1	1	1	1	111	1	٠	41	41	ш	4	1
	Other pressures	Riverine input of organic matter	1		111	1	1	1	1	2 1	1	1	1 1	111	2	2 2	2 2	11	1	2	1	12	2	4	13	2	2 3	12
Ŋ		Pallutingship accidents	2	4	4 !	1	12	Ž	-	1 2	1	-11	2 3	2 2	1	Z 3	2 2	12	4	2	- 1	11	4	4 3	12	-	2 3	12
1		Atmarphoric deparition of diaxins Papulation density (e.g., harmones and pharmacouticals)			:::					+	+	1		H	:	:	,	H	:	뀨	:	12	H	:1	H.		: 1	H.
		Papulation density (e.g., harmones and pharmacouticals) Illegal ailspills	ż			۳				+			2 :			•			i			벁	3	2 3	÷	1	*	۳
1		Waterbarne input of Cd, Hq and Pb								+	+		1 1							1		++	-	+	H÷.		- 1	H:
1		Waterbarne input of Ud, Hq and Pb Atmarpheric deparition of Cd, Hq and Pb							2	+	+			+						+		۲		+	÷	H	#	÷
1		Dircharger of radioactive substances							1	1	H					i						Ħ	-	1	ı i		1	١÷
		Waterbarne input of nitrogen	2		1 1																			2 2				2 2
a			3																						2		2 7	-
3		Waterbarne input of pharpharur																										





- Ice charts Military/Radar Ammunition **Energy areas** Risk areas < ⊕, ⊙, ot b i

SHIPPING TRAFFIC

SHIPPING TRAFFIC

 SAR and oil combating units (areas for sinking vessels)

Sectorial

Need to get current situation data as well as future trends (decades). Planning is looking ahead and preparing, not repairing!

DIRECTIVE 2014/89/EU OF THE EUROPEAN PARLIAMENT AND OF THE COUNCIL of 23 July 2014 - establishing a framework for maritime spatial planning.

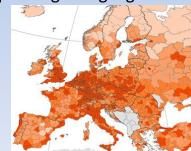
Art. 8.2

- aquaculture areas,
- fishing areas,
- installations and infrastructures for the exploration, exploitation and extraction of oil, of gas and other energy resources, of minerals and aggregates, and for the production of energy from renewable sources,
- maritime transport routes and traffic flows,
- military training areas,
- nature and species conservation sites and protected areas
- raw material extraction areas,
- scientific research,
- submarine cable and pipeline routes,
- tourism,
- underwater cultural heritage.

Fishing intensity (subsurface) for OT, TBB, and DRB gears . ICES

~50% of the worlds population live within 100 km from the coast!

- Socio-economic data is needed in different formats to evaluate current situation and developing needs
 - Where are the foreseen hotspots regarding e.g.
 - Coastal infrastructure
 - Population
 - Economy
 - Pollution
 - Loss of habitats/resources



Population density 2012. www.nordregio.se

The 'difficult' ones

- Ecosystem health
- Cumulative effects
- Climate change
- Setting numbers on or defining 'sustainable growth', 'ecosystem services' and 'ecosystembased management'
- Temporal uses / 3D
- Resolution
 - 500x500m grids are perhaps good 'basin' data but is of little use for regional planners in coastal or archipelagic areas.
- · Standardisation & Harmonisation
- Access / Transparency

And always challenge yourself by asking, is the data's methodology correct, up to date, spatially correct (extent and location), complete and quality assured

How do we solve this?

"If you want to go fast, go alone. If you want to go far, go together." (African proverb)

Thank you for listening!