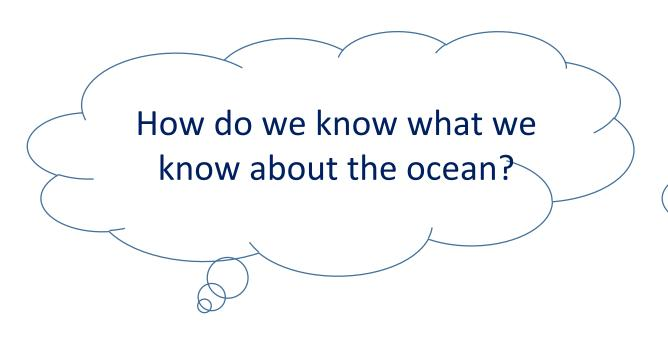
The European Atlas of the Seas

www.european-atlas-of-the-seas.eu

EU4Ocean Arctic Ocean Literacy Festival






What kind of instruments are used to collect information at sea?

Where are they deployed?









What topics are covered in the European Atlas of the Seas?

























What is the European Atlas of the Seas?

- A digital interactive learning tool
- Stunning marine maps and interactive oceanic information covering a wide range of popular marine topics
- 275 interactive map layers and possibility to create custom maps
- All information and maps are easily accessible: no need to create an account
- Maps are available in the 24 official languages of the European Union
- Maps can be quickly printed, shared and embedded in presentations





Behind the Atlas...

- The European Atlas of the Seas is an initiative of the Directorate General for Maritime Affairs and Fisheries (<u>DG MARE</u>) of the European Commission
- It is managed by the European Marine Observation and Data Network (EMODnet) Secretariat, which is financed by the European Union, since 2017. EMODnet is a network of organisations working together to observe the sea and to make the marine data collected freely available and interoperable.



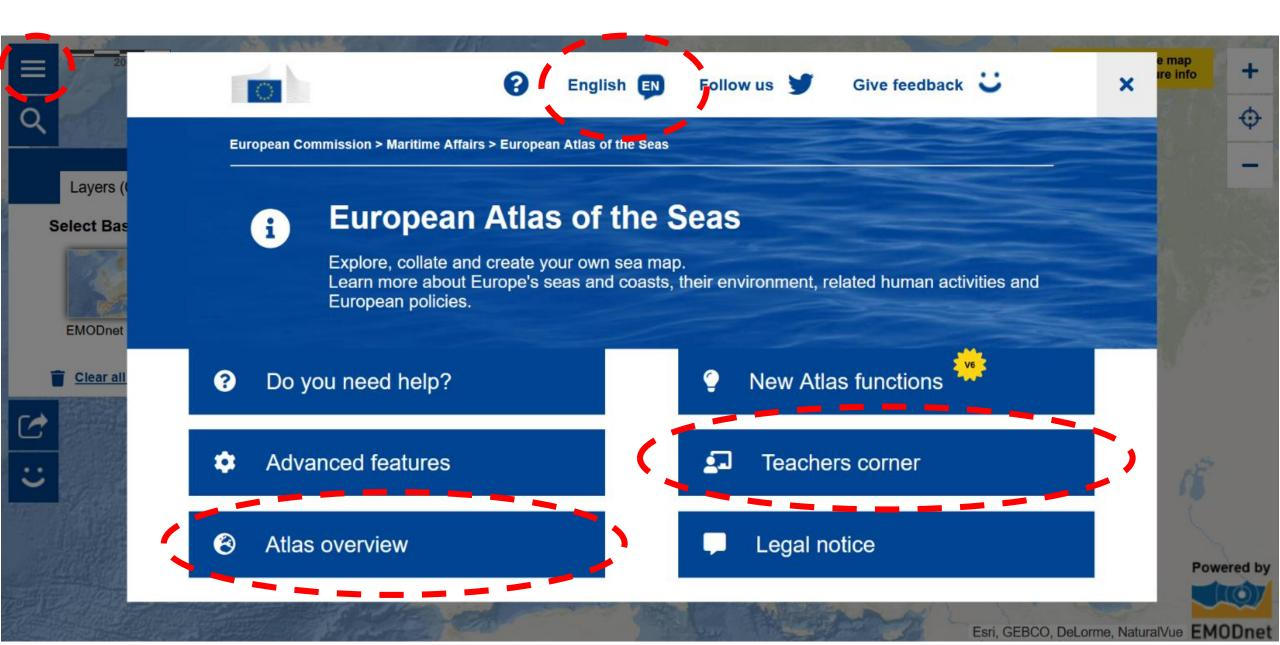


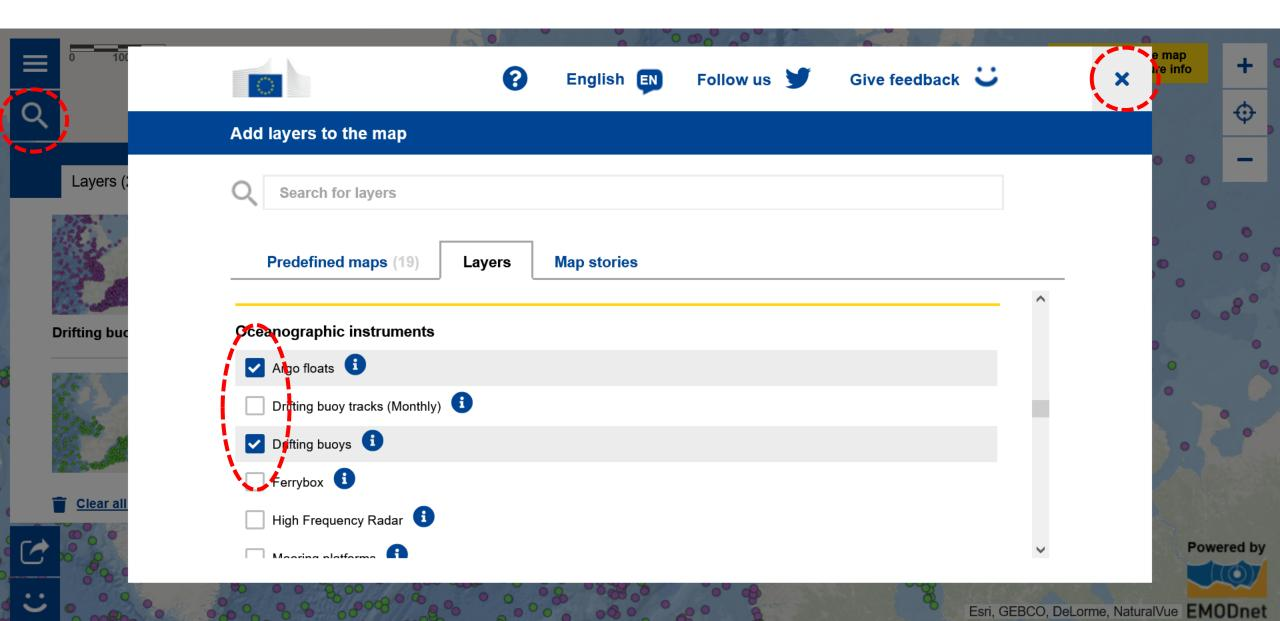
Where does the data come from?

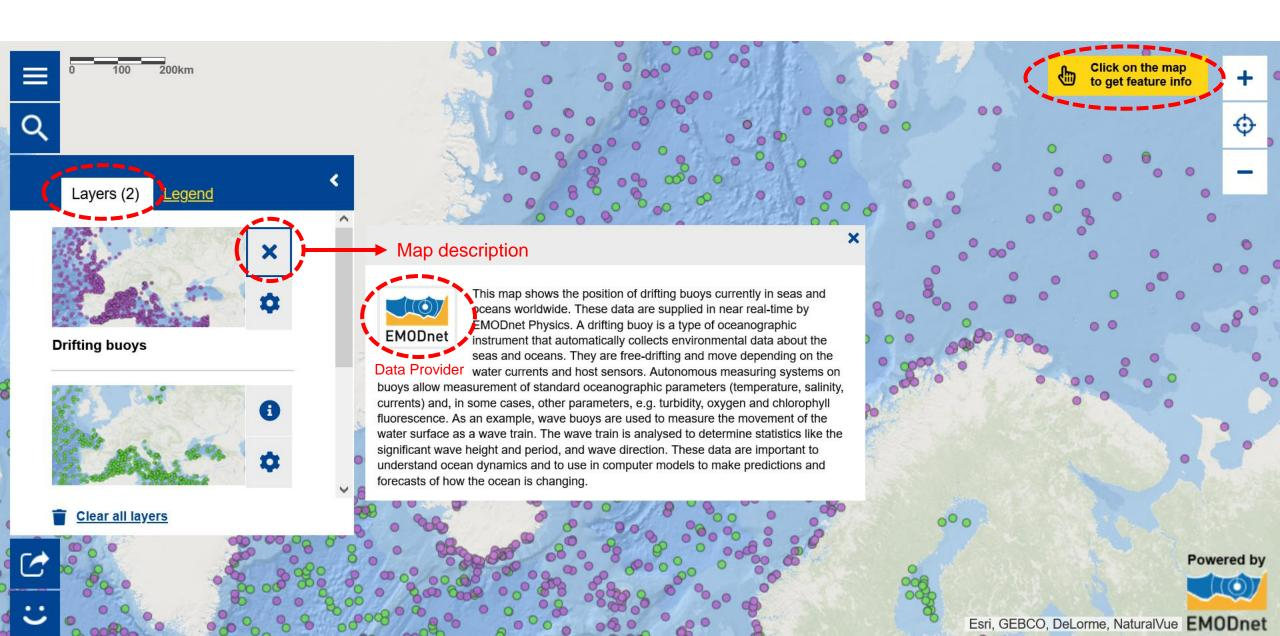
- European Commission, Directorate General for Maritime Affairs and Fisheries (<u>DG MARE</u>)
- Other services of the European Commission
- The European Marine Observation and Data Network (EMODnet)
- The <u>European Environmental Agency</u>
- Eurostat
- Copernicus Marine
- Joint Research Centre
- •



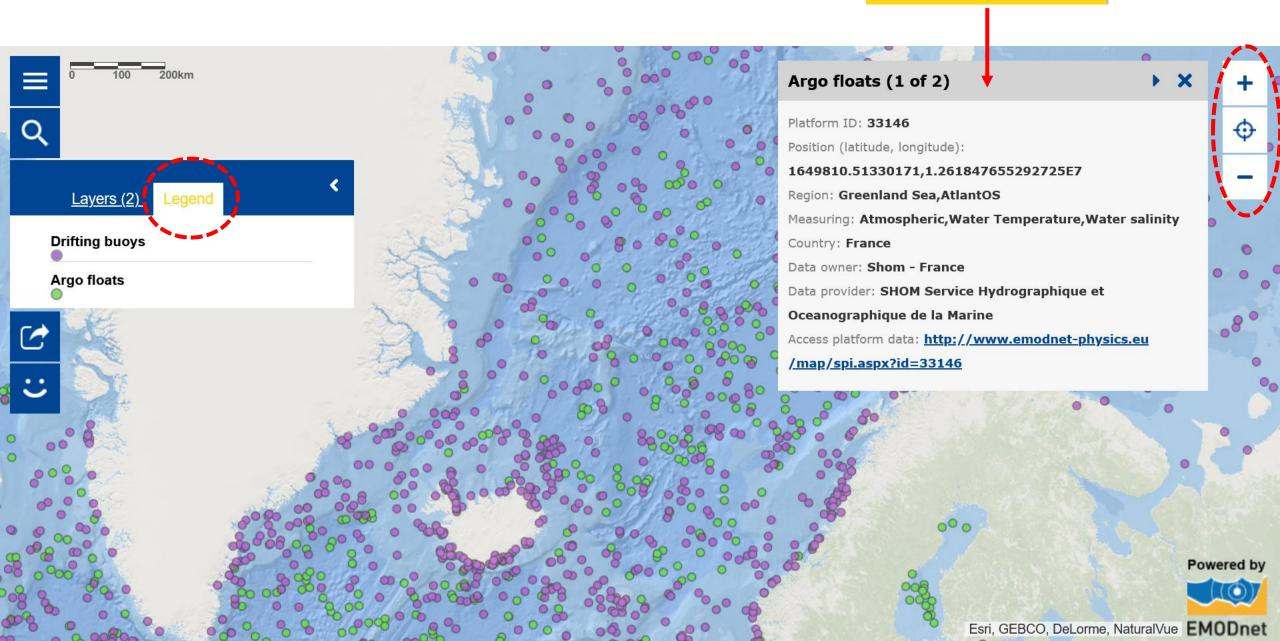


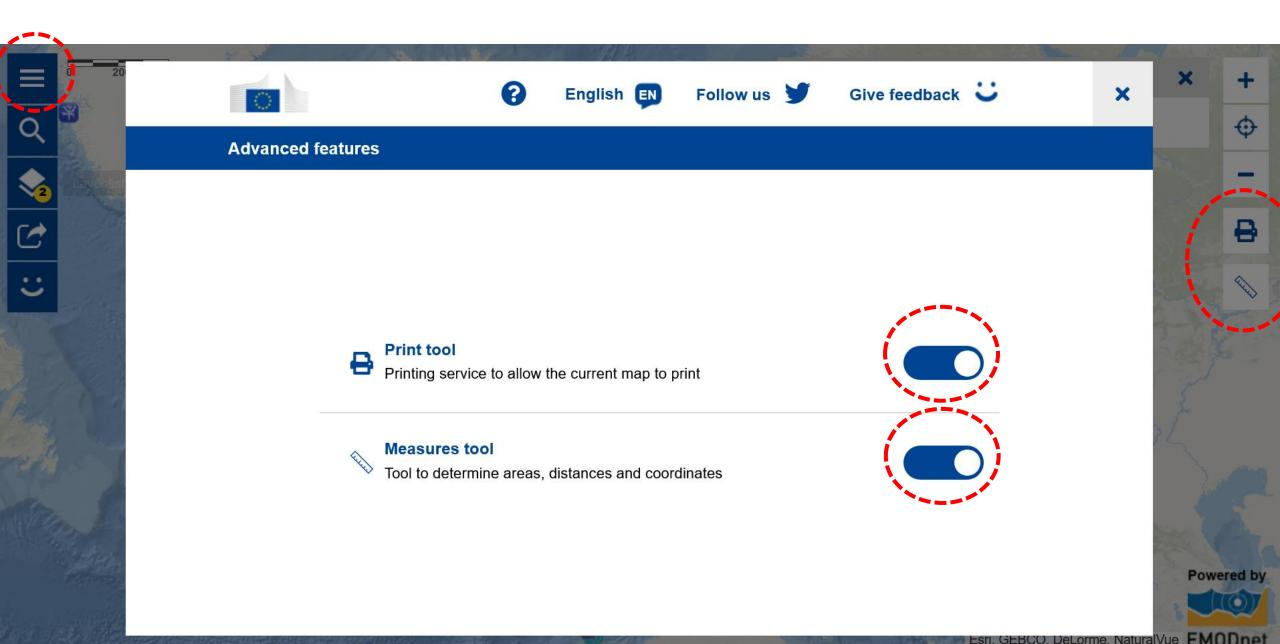


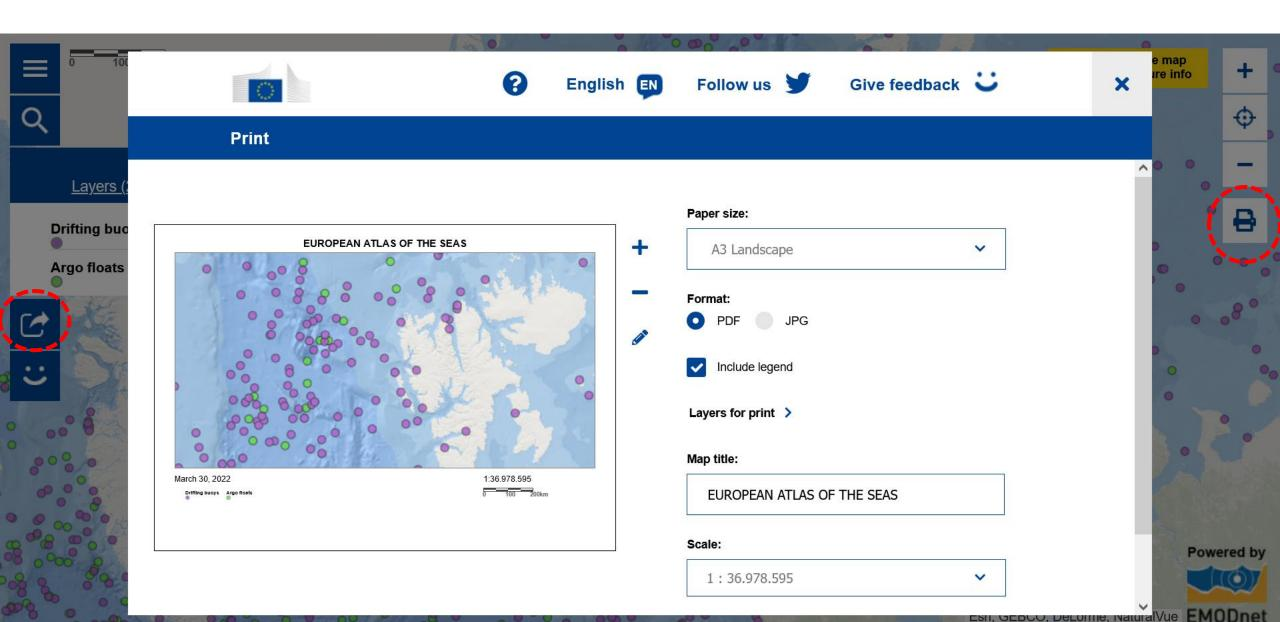




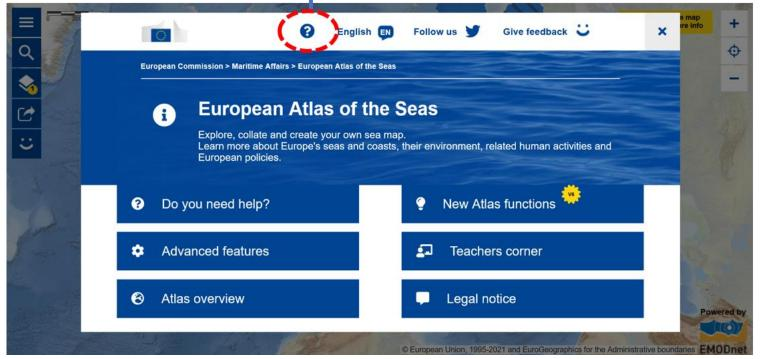








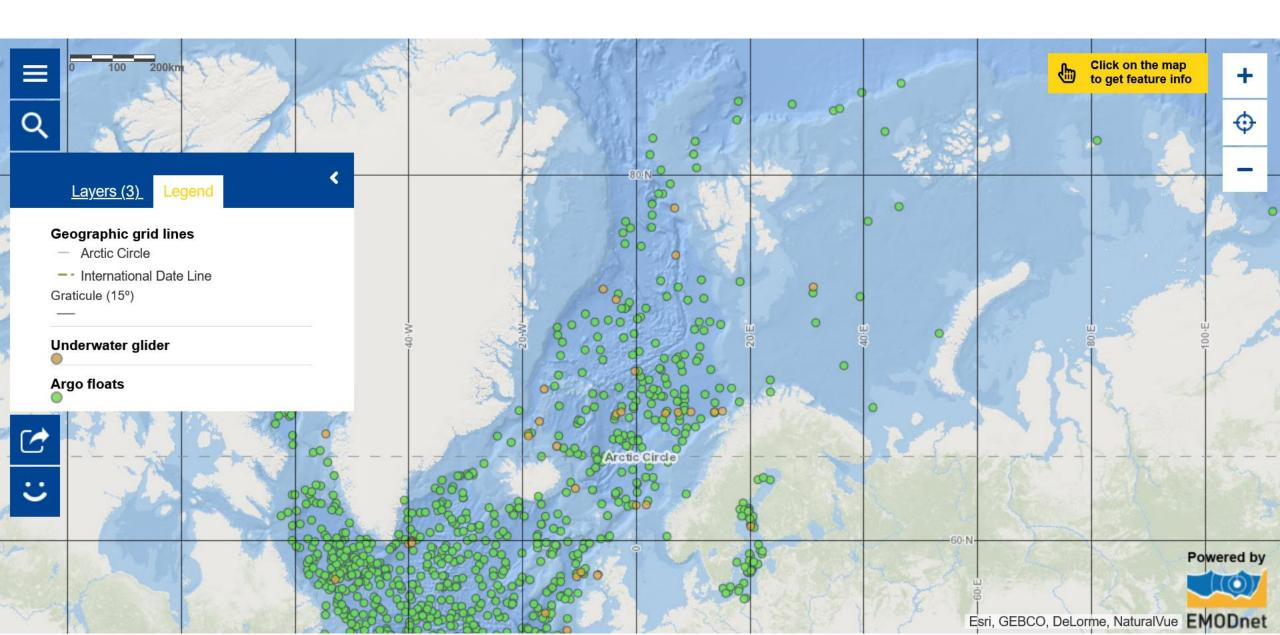









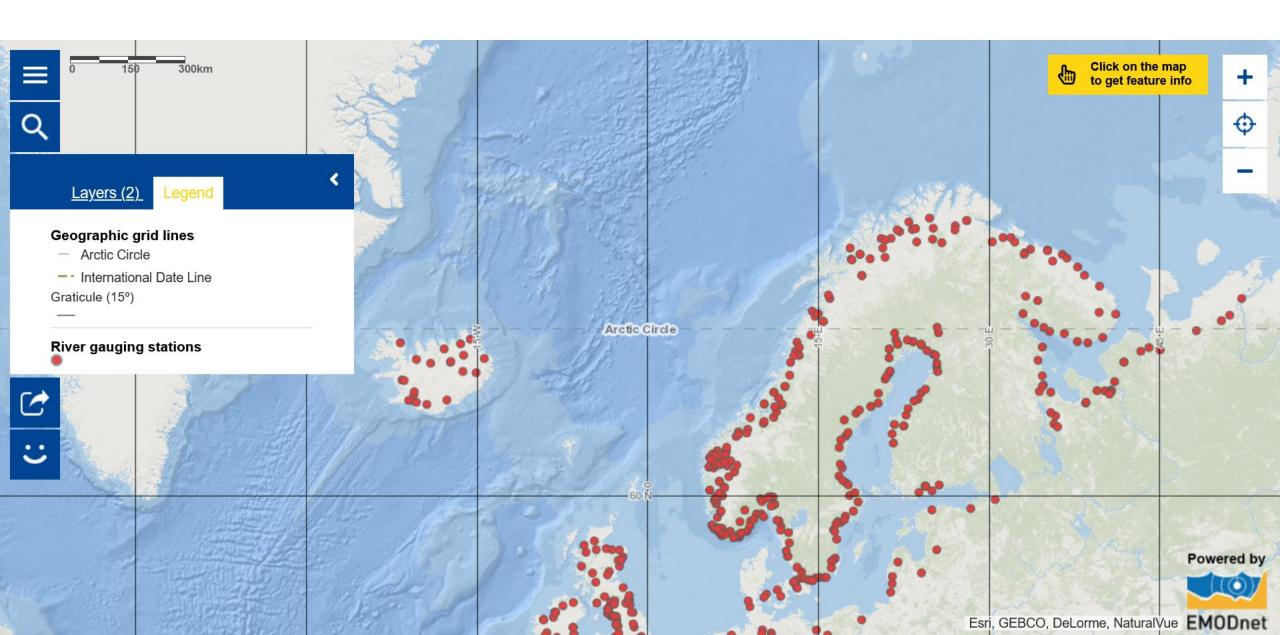
Oceanographic instruments



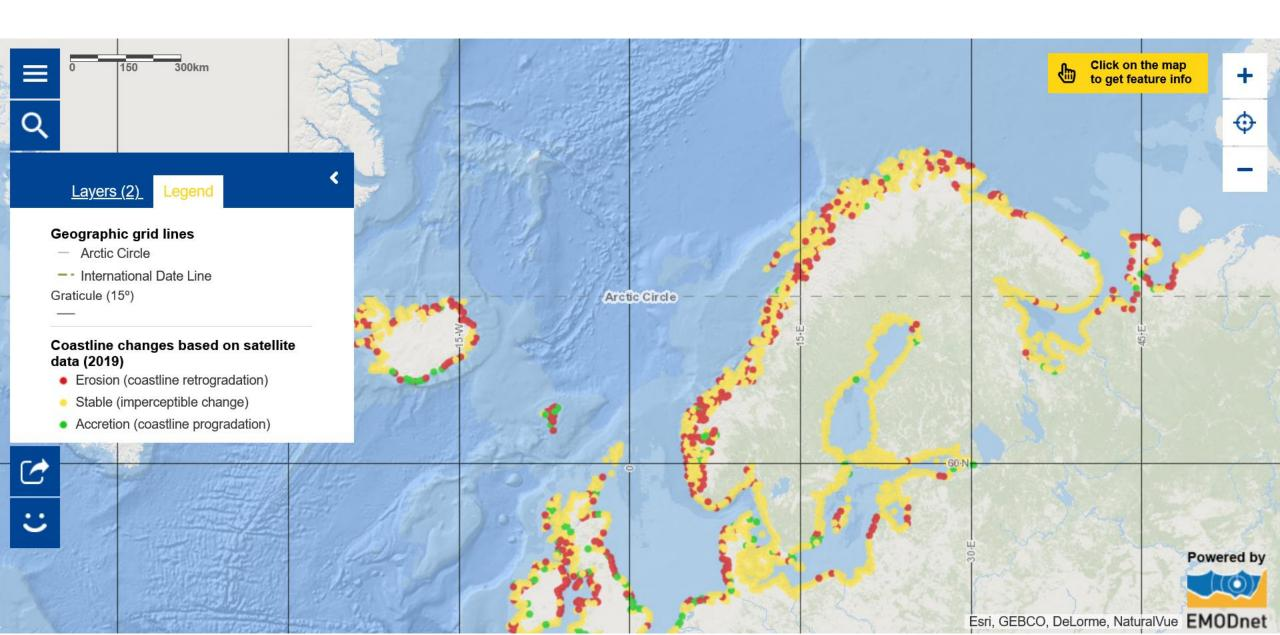
The ocean is warming and land ice is melting



River gauging stations

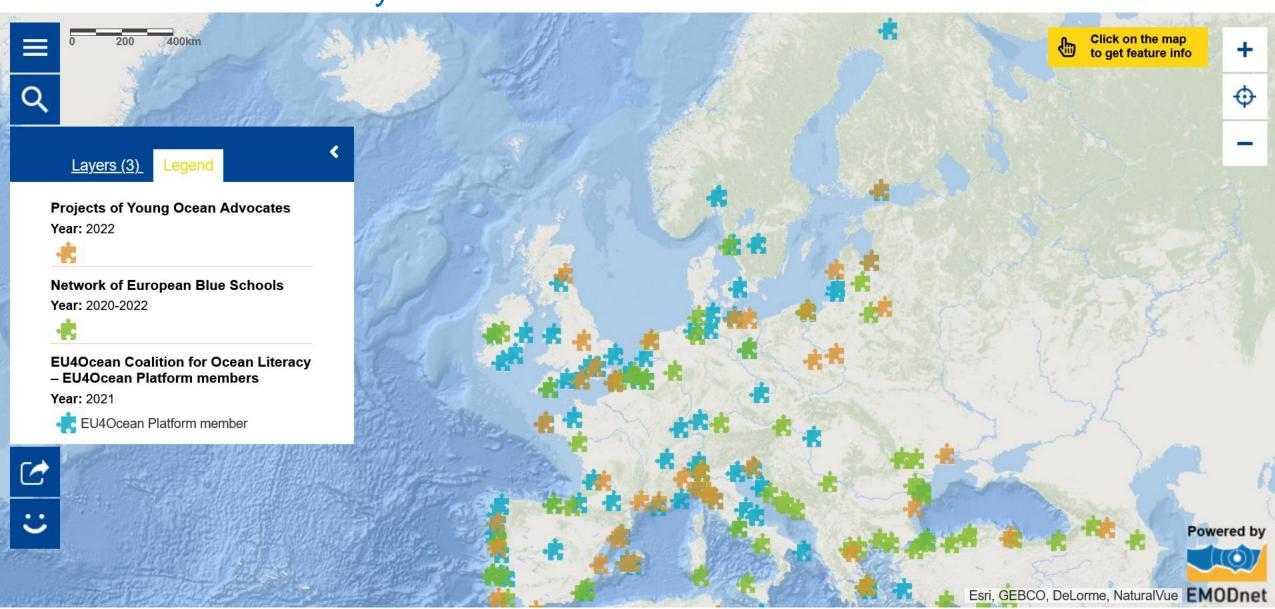


Coastline changes based on satellite data

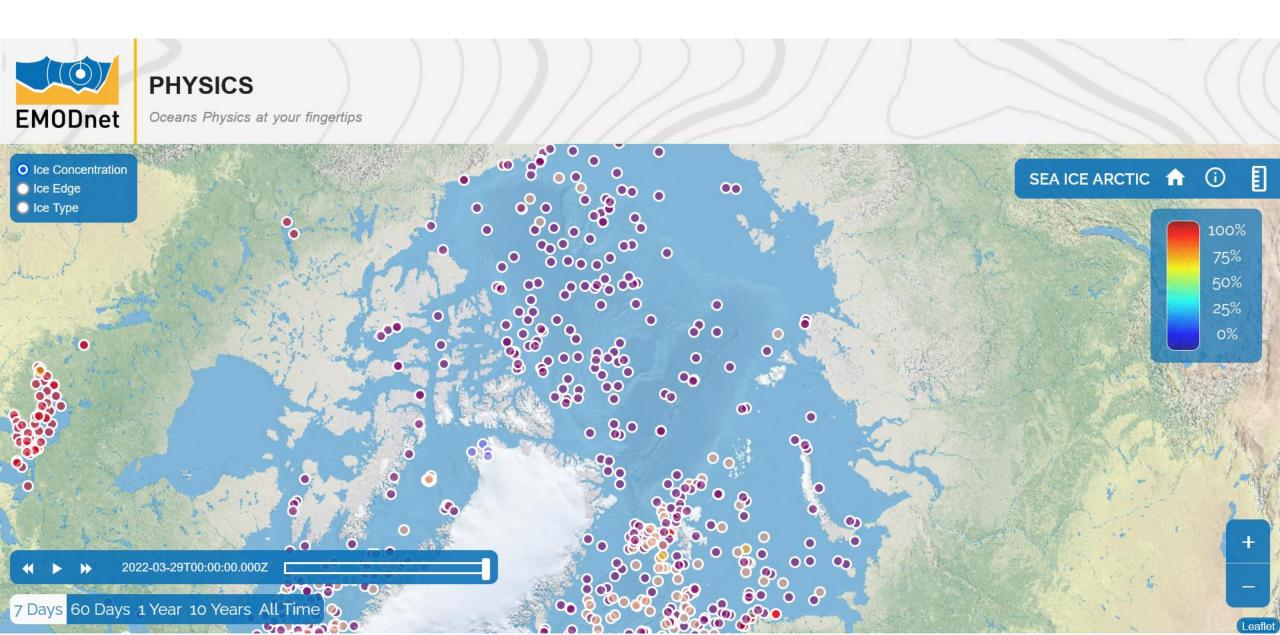


Ocean Literacy – Join the EU4Ocean Coalition!

www.eu-oceanliteracy.eu



EMODnet Sea Ice Arctic



Follow the European Atlas of the Seas on Twitter



