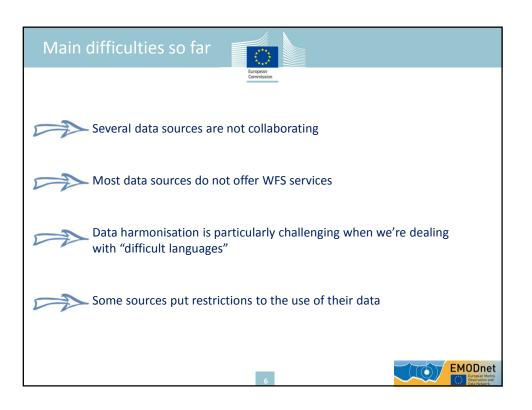
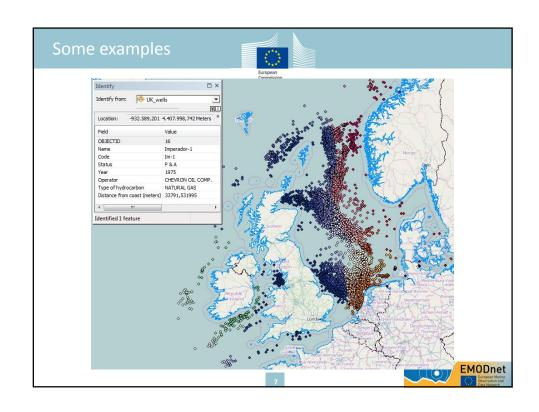
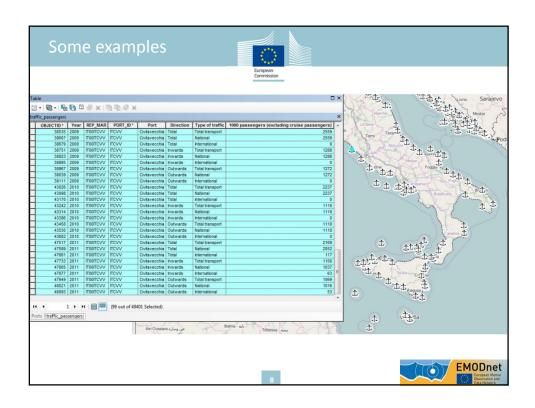


Activity	Geographic type	Attributes
Aggregate extraction	Points (or polygons)	Gravel extracted per year
Shipping	Grid	Average number of vessels per year
Cultural heritage	Points	
Fisheries zones	Polygons	ICES and FAO nomenclature
Hydrocarbon extraction	Point	Status (exploration, exploitation)
Major ports	Point	Traffic
Mariculture	Point	Species; production tonnage per year
Ocean energy facility	Point	Type, status (planned, operational)
Pipelines and cables	Lines	Types of cable/pipeline, width
Protected areas	Polygons	Legal basis for protection
Wind farms	Points	No of turbines, capacity, status
Other areas	Polygons	National or international formal basis









Thanks for your attention!

Key contacts:

Cogea: Alvise Bragadin e-mail: a.bragadin@cogea.it

Alessandro Pititto e-mail: apititto@cogea.it
Luigi Falco (GIS coordinator) e-mail: Ifalco@cogea.it

AND: Dominique Aviat e-mail: dominique.aviat@and-international.com

AZTI: Javier Franco e-mail: jafranco@azti.es

CETMAR: Rosa Chapela e-mail: rchapela@cetmar.org

Eurofish: Anca Sfetcovici e-mail: anca.sfetcovici@eurofish.dk

Lovell Johns: Symon Porteous e-mail: symon.porteous@lovelljohns.com

Wil Adnams (GIS coordinator) e-mail: wil.adnams@lovelljohns.com

